A RESEARCH COLLECTION OF HISTORICAL MAPS AND PRINTS OF THE CARIBBEAN ISLANDS PART 1: PHOTOGRAPHIC PRINTS, PHOTOCOPIES AND FACSIMILES (IDENTIFICATION NUMBERS INCLUDED)

Wm. C. Found, University Professor Emeritus York University

October 13, 2011

INTRODUCTION

Part 1 of the collection of historical Caribbean maps and prints is composed of facsimiles, photographic copies, and photocopies of originals, acquired over a period of approximately 30 years (beginning in 1980). All of the copies were selected for research purposes, primarily for my research on the "Making of the Caribbean Landscape". The bulk of the copies were purchased from libraries, with the legal understanding that the maps/prints were to be used for personal research – and that duplication or publishing of the items could occur only with the full, written agreement of the library in question. Consequently, the maps/prints in this collection may not be copied. In this report, however, I provide full information regarding each item (if available) so that anyone who wants to obtain a personal copy may do so by contacting a relevant library or map/print dealer. If available, I provide information from the British Library since the on-line ordering of copies from that library is particularly expeditious. The copies in this collection will be available for study in the York University Archives.

Items in the Collection

Most of the items in the collection are maps of individual Caribbean islands, dating from the late 16th to the early 19th centuries. The bulk of the maps are from the 1700s. Seventeen maps cover groups of Caribbean islands, focusing on islands in different parts of the Caribbean Sea and the Gulf of Mexico. The collection also includes a number of prints of engravings, often based on drawings by military artists, depicting a variety of Caribbean locales.

Sources

All of the documents were selected and purchased during personal research visits to libraries and other outlets. The copies of maps (printed and manuscript) and prints were obtained from the following libraries: Bibliotèque Nationale de France, British Library, Harvard University, McGill University, National Archives and National Library of The Netherlands, National Library of Jamaica, National Maritime Museum (Greenwich), Royal Geographical Society (London), Royal Tropical Institute (Amsterdam), Uppsalla University, University of Amsterdam, University of Florida, University of Leiden, and the University of Utrecht. The facsimile copies of maps and engravings were all purchased in the Caribbean islands at a variety of outlets in several Caribbean countries. A number of items were acquired at the shops of the Brimstone Hill Fortress Museum (St. Kitts), the National Museum of Barbados, and the St. Eustatius Historical Society Museum.

The largest single source within libraries is the King's Topographic Collection at the British Library, a magnificent collection of maps and engravings collected by King George III. This collection, eventually donated to the British Museum by King George IV, forms an important core of the British Library's map section.

Uses

The maps and engravings can serve a number of research purposes, although they have been relatively unused by scholars to date. My primary interest has been in information related to the development of Caribbean natural and cultural landscapes, and the items in the collection have proven to be indispensible sources. Particularly noteworthy are the many maps that depict "natural" features (shoreline conditions, ocean depths, coral reefs, topographic features, natural vegetation, comments about climatic conditions): property boundaries; military installations; roads; buildings (housing, mills, factories, churches, etc.); land surveys; agricultural land uses; and urban design. Several maps provide information relating to the pre-Colombian population (e.g. "Indian" villages, trails). Others provide a wealth of information regarding the development of cartographic techniques (e.g. scales, projections, fanciful drawings, depiction of slope and elevation, island profiles as seen from the sea, and various other features related to navigation). In many cases maps of the smaller islands include the names of property owners, information that is crucial for the study of economic and social development, in tracing family relationships among different islands, and in general genealogical research. The maps are interesting for what they do not display (e.g. much information related to slavery), and the few maps that do depict this rare information (e.g. slave housing) represent an important untapped resource for future research. The maps should interest researchers with a general concern for the processes and perceptions reflected in the content and the style of illustration in the maps and engravings.

Organization

The following list of maps/prints is organized alphabetically by island, ending with a general category of "West Indies/Caribbean Region" (for maps of groups of islands). Within each island or category, the maps/prints are listed by order of publication, beginning with the earliest items.

Acknowledgements

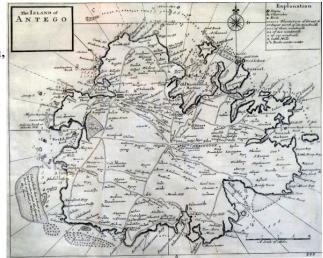
As a professional geographer working in the Caribbean region, I have always had a keen interest in the use of historical maps. This interest was piqued when I received my first personal copy of an historical map, as a gift from Jane Couchman. Over the past many years I have received outstanding professional assistance and encouragement from Trudy Bodak, Head of York University's Map Library; and more recently I have received great assistance from another of York's Professional Librarians, Dana Craig. To these wonderful people, and to the many others, in and outside of the Caribbean, who have offered access to historical maps and assistance with interpretation, I offer my heart-felt thanks.

ANTIGUA

The Island of Antego, (1) 1700?, Moll, coloured photograph, 33 by 48 cm..

Information from the catalogue of the British Library:

System number	004792351
Cataloguing level	Minimal record
Title	The Island of Antego, by H. Moll.
Publisher/year	[1700?]



Citation/references	British Museum, Catalogue of Maps,		
	Prints, Drawings, etc., forming the geographical and topographical		
	collection attached to the Library of his late Majesty King George the third,		
	etc., London, 1829.		
Ownership	Copy at Maps K.Top.123.81. Part of King George III's Topographical		
	Collection. Donated to the nation by George IV.		
Subject	ANTIGUA, Leeward Islands (Island) Maps and charts 1700.		
Added name	George III, King of Great Britain, 1738-1820, former owner.		
	George IV, King of Great Britain, 1762-1830, donor.		
Holdings (All)	Details		
Shelfmark	Maps K.Top.123.81.		

Eyland Antigua, (2) 1720?, Van Keulen, coloured, facsimile, 42 by 57 cm..

Information from the catalogue of the British Library:

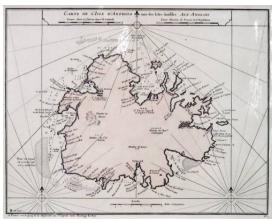
System number	004792353
Title	Het Eyland Antigua, Antego of Santa
	Maria el Antigua, geleegen
	in Westindia onder de Caribis Eylanden By J. van Keulen.
Publisher/year	Amsterdam, [1720?]
Subject	ANTIGUA, Leeward Islands (Island) Maps and charts 1720.[blmlsh]
Holding info	Maps * 81710.(1.)
Shelfmark	Maps * 81710.(1.)

Carte de L'Isle D'Antigoa – une des Isles Antilles

<u>AUX ANGLOIS</u>, (3) 1740, Buache?, coloured photograph from the University of Leiden, 18.5 by 25 cm.

Information from the Map Library, University of Leiden:

Original map measurement: 23.5 by 31.8 cm.. Coloured, numbered 10. Call number: Collection of Bodel Nijenhuis Port 188 N 154. Maker of the map is PB (the keeper of the collection suggests that the maker MIGHT be Philippe Buache, although no direct evidence exists). Outside the frame is printed: "A Paris sur le quay de la Megisserie au St. Esprit. Avec privilege du Roy". Portef. 188, No. 154.



<u>A New and Accurate Map of the Island of Antigua or Antego</u>, (4) 1747, Bowen, black and white facsimile (reduced in scale), 24 by 32 cm.

Information from the David Rumsey Collection:

Full Title: A new and accurate map of the island of Antigua or Antego, taken from surveys, and adjusted by astronl. observations. Containing all the towns, parish churches, forts, castles, windmills, roads &c. By Eman. Bowen. (London: Printed for William Innys, Richard Ware, Aaron Ward, J. and P. Knapton, John Clarke, T. Longman and T. Shewell, Thomas Osborne, Henry Whitridge ... M.DCC.XLVII)Author: Bowen, EmanuelDate: 1747

This historical cartographic image is part of the David Rumsey Historical Map Collection, www.davidrumsey.com, a large collection of online antique, rare, old, and historical maps, atlases, globes, charts, and other cartographic items. Read more about the Collection. Or you can view the entire David Rumsey Map Collection in Insight.

Full David Rumsey Map Collection Catalog Record:

Author: Bowen, Emanuel

Date: 1747 Short Title: Antigua or Antego. Publisher: London: William Innys [et al.] Type: Atlas Map Object Height cm: 32



Object Width cm: 23

Scale 1: 130,000

Note: Engraved map. Shows shoals, rocks under water, sugar works, cattle mills, etc. Has geographical notes and ornamental cartouche. Relief shown pictorially; depths by soundings.

Reference: cf. LC Maps and charts of North America and the West Indies 1750-1789, 1999 (1752 ed.); P-Maps, p. 115 (1752 ed.); NMM p.356; M&B p 166.

Country: Antigua and Barbuda

List No: 3733.066

Page No: No. 67

Series No: 69

Published In: A complete system of geography. Being a description of all the countries, islands, cities, chief towns, harbours, lakes, and rivers, mountains, mines, &c. of the known world ... In two volumes. The whole illustrated with seventy maps, by Emanuel Bowen, Geographer to His Majesty, being all new-drawn and ingraved according to the latest discoveries and surveys; making, of themselves, a complete atlas, for the sse of gentlemen, merchants, mariners, and others, who delight in history and geography ... Vol. 1. London: Printed for William Innys, Richard Ware, Aaron Ward, J. and P. Knapton, John Clarke, T. Longman and T. Shewell, Thomas Osborne, Henry Whitridge ... M.DCC.XLVII.

Publication Author: Bowen, Emanuel

Publication Date: 1747

Publication Reference: cf P614 (1752 edition of A Complete Atlas...); NMM p.356; M&B p 166.

Publication Note: In the title Bowen states that he is "Preserving all that is useful in the Fourth and Last edition of the Complete Geographer, publish'd under the name of Herman Moll, &c." The 70 maps were also published in two other forms: in "A Complete Atlas" of 1752, and as the Maps for the "Complete Collection of Voyages" by John Harris, in 1744-48 (M&B). The text is massive and interesting, and there are several important maps of America: America, West Indies, Mexico, Louisiana, Carolina, Virginia, Pennsylvania et al, and Newfoundland et al. The map of the World in Hemispheres is lacking in this copy. Both volumes are newly bound in full brown leather covered boards with "Geography. Vol. 1" and -Geography. Vol. 2" embossed on the spine in gilt.

Publication List No: 3733.000

Publication Type: Geography Book

Publication Maps: 70

Publication Height cm: 43

Publication Width cm: 28

Image No: 3733066


<u>**Carte Reduite De L'Isle D'Antigue**</u>, (5) 1758, Bellin, for M. Le Marquis De Massiac. Three copies: two black and white photocopies, 41 by 57 cm.; and one coloured facsimile, 41 by 57 cm..

Information from the catalogue of the British Library:

System number Cataloguing level Title

Publisher/year Subject

Added name Holdings (All) Shelfmark 004792358 Minimal record Carté réduite de l'Isle d'Antigua. Dressée ... par le S. Bellin. Paris, 1758. ANTIGUA, Leeward Islands (Island) - --Maps and charts -- 1758. BELLIN, Jacques Nicolas. Details Maps 147.e.8.(27.)



Antigua, (6) 1775, Baker/Jefferys, black and white photocopy, 51 by 62 cm.. Two copies.

Information from the catalogue of the British Library:

System number 004792359	A CONTRACT		
Title Antigua. Surveyed by Robert Baker			
engraved and improved by Thomas Jefferys.	NO 30		
[Scale,] one sea league [= 105 mm]	ANTIGO ANTIGO		
Cartographic data [Scale,] one sea league [= 105 mm].	ROALET BA		
Publisher/year London : R. Sayer and J. Bennett, 1775.	Theoret Jarris Theoret Jarris Theoret Jarris Theoret Jarris Theoret Jarris		
Physical descr. 640 x 500 mm.			
note (In: The West India Atlas By Thomas Jefferys, etc)			
Subject ANTIGUA, Leeward Islands (Island) Maps and charts 1775.[blmlsh	ANTIGUA, Leeward Islands (Island) Maps and charts 1775.[blmlsh]		
Other editions [Antigua. Surveyed by Robert Baker engraved and improved by Thoma.	[Antigua. Surveyed by Robert Baker engraved and improved by Thomas		
Jefferys [Scale,] one sea league [= 105 mm]] London: R. H. Laurie, 1860			
Holding info 118.f.14.			
Shelfmark 118.f.14.			

<u>A Plan of the Town of Saint John, in the Island of Antigua</u>, (7) 1788, Killian, coloured

photograph, 33 by 48 cm..

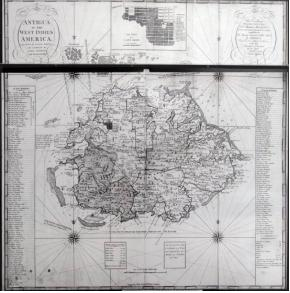
Information from the catalogue of the British Library:

System number	004924028	
Cataloguing level	Minimal record	
Title	A Plan of the Town of Saint John, in the	
	Island of Antigua. Surveyed by John Killian	
	in the year 1788.	SAINT JOHN
	A scale of 600 feet $[= 125 \text{ mm.}]$	
Cartographic data	A scale of $600 feet[= 125 mm]$.	
Publisher/year	[London], [1790]	
Physical descr.	895 x 555 mm.	LITU WITH STOL
Citation/references	British Museum, Catalogue of Maps, Prints,	Drawings, etc., forming the
	geographical and topographical collection a	ttached to the Library of his
	late Majesty King George the third, etc., Lon	don, 1829.
Ownership	Copy at Maps K.Top.123.84. Part of King George III's Topographical	
-	Collection. Donated to the nation by George	IV.
Subject	SAINT JOHN'S, Antigua (City and Harbour) 1790.	
Added name	KILLIAN, John. George III, King of Great Britain, 1738-1820, former	
	owner. George IV, King of Great Britain, 17	
Holdings (All)	Details	
Shelfmark	Maps K.Top.123.84.	
v		

<u>Antigua in the West Indies America</u>, (8) 1793, Luffman/Faden, pair of overlapping black and white photographs, each 30.5 by 41 cm.

Information from the catalogue of the British Library:

System number	004792363
Title	Antigua in the West Indies. Laid down
	by actual survey and engraved by
	J. Luffmann in the years 1787 and 1788.
Publisher/year	[London] : W. Faden, 1793.
Subject	ANTIGUA, Leeward Islands (Island)
	Maps and charts 1793.[blmlsh]
Added name	LUFFMAN, John.
Holding info	Maps 23.e.1.(1.)
Holding info	Maps K.Top.123.83.
Holdings note	[Another copy]
Shelfmark	Maps 23.e.1.(1.)
Shelfmark	Maps K.Top.123.83.

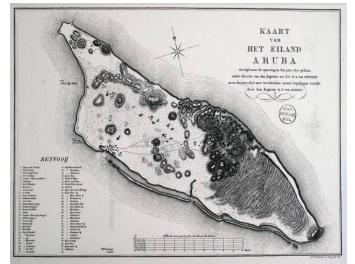


ARUBA

Kaart van Het Eiland Aruba, (9) 1825, Spengler/Raders, black and white photograph, 35 by 50 cm.. Two copies.

Information from the catalogue of the University of Amsterdam:

Titel: Kaart van het eiland Aruba / gevolgt naar de opmeting in den jare 1820 genomen onder directie van den kapitein ter zee W.A. van Spengler en in den jare 1825 met verscheidene nieuwe bepalingen verrijkt door den kapitein R.F. van Raders, [S.l.], [1825] Schaal: [ca. 1:72.000] *Vervaardiger(s): W.A./van Spengler, R.F./van Raders* Inhoudsdatering: 1825 Soort: kaart Vorm: 1 kaart, 39,5 x 49 cm Druktechniek: manuscript, ged. gekleurd Signatuur: UB : Kaartenzl: 104.02.17 EPN: 308918827 Basisclassificatie: 74.26 Midden- en Zuid-Amerika Trefwoord: 7.483 Aruba Rechten: © Universiteit van Amsterdam.



BARBADOS

A Topographicall Description and Admeasurement of the Yland of Barbados in the West Indyaes with the Names of the Seuerall Plantacons, (10) 1647, Ligon. Two copies: coloured facsimile (36 by 50 cm.) and black and white photograph (39 by 54 cm.).

Information from the catalogue of the British Library:

System number 004799382 Cataloguing level Minimal record Title A Topographical Description and Admeasurement of the Yland of Barbados in the West Indyaes. With the Mrs Names of the Seuerall plantacons. A Scale of five miles = 89 mm. Cartographic data A Scale of five miles = 89 mm. Publisher/year London : Humphrey Moseley, 1657. Physical descr. 518 x 369 mm. fol. Ownership Copy at Maps K.Top.123.114. Part of King George III's Topographical Collection. Donated to

Part of King George III's Topographical Collection. Donated to the nation by George IV. note (In: "A True & Exact History of the Island of Barbados ... By Richard Ligon." p. 1) Citation/references British Museum, Catalogue of Maps, Prints, Drawings, etc., forming the



geographical and topographical collection attached to the Library of his late Majesty King George the third, etc., London, 1829. Subject BARBADOS - -- Maps and charts -- 1657. Added name George III, King of Great Britain, 1738-1820, former owner. George IV, King of Great Britain, 1762-1830, donor. Other editions [A Topographical Description and Admeasurement of the Yland of Barbados in the West Indyaes. With the Mrs Names of the Seuerall plantacons. A Scale of five miles = 89 mm] London: Peter Parker, 1673 (Uk)MP17.0000013369.1 Related item Other edition available: [A Topographical Description and Admeasurement of the Yland of Barbados in the Mrs Names of the Seuerall plantacons. A Scale of five miles = 89 mm] London: Peter Parker, 1673 (Uk)MP17.0000013369.1 Related item Other edition available: [A Topographical Description and Admeasurement of the Yland of Barbados in the West Indyaes. With the Mrs Names of the Seuerall plantacons. A Scale Scale of five miles = 89 mm] London: Peter Parker, 1673 (Uk)MP17.0000013369.1 Related item Other edition available: [A Topographical Description and Admeasurement of the Yland of Barbados in the West Indyaes. With the Mrs Names of the Seuerall plantacons. A Scale of five miles = 89 mm] Holdings (All) Holdings note Map Collections 455.a.18. Text Shelfmark Maps K.Top.123.114. t Shelfmark 455.a.18 Geographic class. 912.72981 ddc

Barbados, (11) c. 1680, Ogilvie. Two copies: black and white photograph (17 by 21 cm.); and coloured facsimile (29.5 by 36 cm.).

Information from the catalogue of the British Library:

Cataloguing level Author - personal Title Novissima et Descriptio per Johan Regium.	Ogilby, John, 1600-1676. Acuratissima Barbados. mem Ogiluium Cosmographum	
Cartographic data	Scale not given.	
2	[London : J. Ogilby, 1671].	
Physical descr.	1 map : b&w ; 28 x 35 cm., on sheet 44.5 x 52 cm.	
Other formats	Also available as electronic reproduction. London : The British Library, [2007-2010].	
Copy note Copy	at 648.b.24. Between pp.376-377.	
1, 1,	idos Maps Early works to 1800.	
	aps Early works to 1800.	
Collection subset	Scanned maps and views	
	nerica, being the latest and most accurate description of the New World;	
containing the original of the Inhabitants, and the remarkable voyages thither: the conquest of		
5 5	d other provinces and territories, with the several Europæn plantations in	
those parts; with a		
Holdings (All)	Details	
Shelfmark 457.f.	14.	
Shelfmark 648.b.		
Shelfmark 152.i.	1.	
Digital Object	[Filename: 015526326a1_003612259.jpg, File Extension: jpg, Object Size:	
117 KB, Last Update	: 29/06/2010] Novissima et Acuratissima Barbados. Descriptio per	
Johannem Ogiluium	Cosmographum Regium.	

Barbados, (12) c. 1684, Sloane, manuscript map in the British Library, coloured photograph, 33 by 48 cm..

Information from the catalogue of the British Library:

A map of the island of Barbadoes, on vellum: 1 f. 5 in. x 1 f. 2 in. It accompanies an account of Barbadoes and the government 1683-1684. Sloane MS. 2441. Additional MS. 5414.15.

A New Map of the Island of Barbadoes, (13) 1685, Lea. Two copies: coloured facsimile (44 by

51 cm.); and black and white photocopy (49 by 57 cm.).

Information from the catalogue of the British Library:

A New Map of the Island of Barbadoes, wherein every Parish, Plantation, Watermill, Windmill and Cattlemill is described with the name of the present possessor, and all things els [sic] remarkable according to a late Exact Survey thereof. By Phillip Lea And John Seller ... A Scale of English miles, 4[= 125 mm.]. 658 by 475 mm. Phillip Lea and John Seller: London, [1685]. MAPS 82350. (1.)

[Another copy. In A Collection of Charts of the World by John Seller.] Pl. 36. [John Seller: London, 1690.] fol. MAPS29.e.23.(36.)

Prospect of Bridgetown, Barbados, (14) 1695, Copen, coloured photograph of lithographic print, 33 by 48 cm.

Information from the catalogue of the British Library:

System number 004809120 Cataloguing level

Minimal record Title <u>A</u>Prospect <u>of Bridge Town in Barbados</u>. <u>1695. By S.</u> Copen. J. Kip fecit. Publisher/year <u>London, 1695.</u> Physical descr. 1150 x 410 mm. Subject BRIDGETOWN<u>,</u>







Barbados --- Views -- 1695. Added name COPEN, Samuel. <u>KIP, John.</u> Holdings (All) <u>Details</u> Holdings note Map Collections Maps * 82380.(2.) [A reproduction.] Reprinted from "The West India Committee Circular." No. 381, of May 6th, 1913. 510 x 190 mm. 1913 Shelfmark Maps * 82380.(1.) Shelfmark Maps * 82380.(2.) Geographic class. 912.72981 ddc

<u>A New and Exact Map of the Island of Barbadoes in America</u>, (15, 15a, 15b, 15c, 15d) 1721, Mayo, five sheets (including the list of subscribers), black and white. The title sheet is a photocopy (60 by 49 cm.); and the other four sheets are photographic prints, each 48 by 33 cm..

Information from the catalogue of the British Library:

System number004799393Cataloguing levelMinimal recordTitleA New and exact Map of the Island of Barbadoes inAmerica, according to an actual & accurate survey madein the years 1717 to 1721.

Approved by the Royal Society, and authorized by His Majesty's Royal Licence.

By William Mayo. Engraved by John Senex, 1722.

To the Most High Puisant & Noble Prince James Bruges



Duke of Chandos, Marquis and Earl of Carnarvon ... this Map is dedicated by ... William Mayo. A scale of English statute miles, 4[=8 inches]. (A Plan of Bridge Town; A Prospect of Codrington College, etc).

Cartographic dataA scale of English statute miles, 4[=8 inches].Publisher/year[London], 1722.Physical descr.1110 x 940 mm.

Ownership Copy at Maps K.Top.123.117.2 TAB. Part of King George III's Topographical Collection. Donated to the nation by George IV.

Citation/references British Museum, Catalogue of Maps, Prints, Drawings, etc., forming the geographical and topographical collection attached to the Library of his late Majesty King George the third, etc., London, 1829.

Subject BARBADOS - -- Maps and charts -- 1722.

Added name George III, King of Great Britain, 1738-1820, former owner.

George IV, King of Great Britain, 1762-1830, donor.

Other editions [A New and exact Map of the Island of Barbadoes in America, according to an actual & accurate survey made in the years 1717 to 1721. Approved by the Royal Society, and authorized by His Majesty's Royal Licence. By William Mayo. Engraved by John Senex, 1722. To the Most High Puisant & Noble Prince James Bruges Duke of Chandos, Marquis and Earl of Carnarvon ... this Map is dedicated by ... William Mayo. A scale of English statute miles, 4[= 8 inches]. (A Plan of Bridge Town; A Prospect of Codrington College, etc)] [1750] (Uk)MP17.0000013379.1

Related item Other edition available: [A New and exact Map of the Island of Barbadoes in America, according to an actual & accurate survey made in the years 1717 to 1721. Approved by

the Royal Society, and authorized by His Majesty's Royal Licence. By William Mayo. Engraved by John Senex, 1722. To the Most High Holdings (All) Details Shelfmark Maps K.Top. 123.117.2 TAB. Geographic class. 912.72981 ddc

The Island of Barbadoes, (16) 1729, Moll, coloured, facsimile, 31 by 39 cm..

Information from the catalogue of the British Library:

System number 004799391 Cataloguing level Minimal record Title <u>The Island of Barbadoes, by H. Moll.</u> Publisher/year [1720?] Ownership Copy at Maps K.Top.123.118.1. Part of King George III's Topographical Collection. Donated to the nation by George IV. Citation/references British Museum, Catalogue of Maps, Prints, Drawings, etc., forming the geographical and topographical collection attached to the Library of his late Majesty King George the third, etc., London, 1829.

Subject BARBADOS - -- Maps and charts -- 1720. Added name MOLL, Herman. George III, King of Great Britain, 1738-1820, former owner. George IV, King of Great Britain, 1762-1830, donor. Holdings (All) Details Shelfmark Maps K.Top. 123.118.1. Geographic class. 912.72981 ddc

Barbadoes, (17) 1747, Bowen, coloured, facsimile, 35 by 44 cm.

Information from the David Rumsey Collection:

Full Title: An accurate map of the Island of Barbadoes. Drawn from an actual survey containing all the towns, churches, fortifications, roads, paths, plantations &c. By Eman. Bowen. (London: Printed for William Innys, Richard Ware, Aaron Ward, J. and P. Knapton, John Clarke, T. Longman and T. Shewell, Thomas Osborne, Henry Whitridge ... M.DCC.XLVII) Author: Bowen. Emanuel

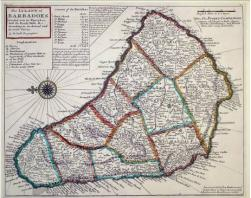
Date: 1747

This historical cartographic image is part of the David Rumsey Historical Map Collection, www.davidrumsey.com, a large collection of online antique, rare, old, and historical maps, atlases, globes, charts, and other cartographic items. Read more about the Collection. Or you can view the entire David Rumsey Map Collection in Insight.

Full David Rumsey Map Collection Catalog Record:

Author: Bowen, Emanuel





Date: 1747

Short Title: Barbadoes.

Publisher: London: William Innys [et al.]

Type: Atlas Map

Object Height cm: 35

Object Width cm: 43

Scale 1: 85,000

Note: Engraved map. Relief shown pictorially. Includes table of parish acreages and ornamental cartouche.

Reference: cf. LC Maps and charts of North America and the West Indies 1750-1789, 2085 (1752 ed.); P-Maps, p. 135 (1752 ed.); NMM p.356; M&B p 166.

Country: Barbados

List No: 3733.068

Page No: No. 69

Series No: 71

Published In: A complete system of geography. Being a description of all the countries, islands, cities, chief towns, harbours, lakes, and rivers, mountains, mines, &c. of the known world ... In two volumes. The whole illustrated with seventy maps, by Emanuel Bowen, Geographer to His Majesty, being all new-drawn and ingraved according to the latest discoveries and surveys; making, of themselves, a complete atlas, for the sse of gentlemen, merchants, mariners, and others, who delight in history and geography ... Vol. 1. London: Printed for William Innys, Richard Ware, Aaron Ward, J. and P. Knapton, John Clarke, T. Longman and T. Shewell, Thomas Osborne, Henry Whitridge ... M.DCC.XLVII.

Publication Author: Bowen, Emanuel

Publication Date: 1747

Publication Reference: cf P614 (1752 edition of A Complete Atlas...); NMM p.356; M&B p 166.

Publication Note: In the title Bowen states that he is "Preserving all that is useful in the Fourth and Last edition of the Complete Geographer, publish'd under the name of Herman Moll, &c." The 70 maps were also published in two other forms: in "A Complete Atlas" of 1752, and as the Maps for the "Complete Collection of Voyages" by John Harris, in 1744-48 (M&B). The text is massive and interesting, and there are several important maps of America: America, West Indies, Mexico, Louisiana, Carolina, Virginia, Pennsylvania et al, and Newfoundland et al. The map of the World in Hemispheres is lacking in this copy. Both volumes are newly bound in full brown leather covered boards with "Geography. Vol. 1" and -Geography. Vol. 2" embossed on the spine in gilt.

Publication List No: 3733.000

Publication Type: Geography Book

Publication Maps: 70

Publication Height cm: 43

Publication Width cm: 28

Image No: 3733068

A New and Accurate Map of the Island of Barbadoes, (18)

Mayo, 1756, sepia, facsimile, 34 by 40 cm.

Information from the David Rumsey Collection:

Collection: David Rumsey Collection Author: Jefferys, Thomas Date: 1775 Short Title: Barbadoes. Publisher: Sayer and Bennett London Type: Atlas Map Obj Height cm: 61 Obj Width cm: 48 Scale 1:65,000



Note: Engraved map showing forested areas, shoals, parishes, forts, churches, landowners with sugar processing facilities, etc. Relief shown by hachures. Includes table showing acreages of the 11 parishes.

Reference: cf LC Maps and charts of North America and the West Indies1750-1789, 2092 (1775 and later eds.); NMM 360 (1775 edition), 366 (1796 edition); P2701 (1787 edition), P2702 (1794 edition)

Country: Barbados

Full Title: Barbadoes, surveyed by William Mayo, engraved and improved by Thomas Jefferys, Geographer to the Kind. London, printed for Robt. Sayer, Map & Printseller, no. 53 in Fleet Street as the Act directs 20 Feby 1775.

List No: 4723.034

Page No: X

Series No: 53

Publication Author: Jefferys, Thomas

Pub Date: 1788

Pub Title: The West-India atlas: or, a compendious description of the West-Indies: illustrated with forty one correct charts and maps, taken From actual surveys. Together with an historical account of the several countries and islands which compose that part of the world.

Pub Reference: cf NMM 360 (1775 edition), 366 (1796 edition); P2701 (1787 edition).

Pub Note: This is a superb atlas of the West Indies and a companion atlas to Jeffery's American Atlas also first issued in 1775. The latest date on the charts in this copy is 1788 (The Cape Verd Islands). There is a beautifully illustrated title page that precedes the main title page, which reads "The West Indian Atlas..." Jefferys died in 1771; Sayer and Bonnet acquired his materials in preparation for this atlas, and published the atlas posthumously under his name (as they did with the American Atlas) in 1775. The heart of this atlas and the most detailed part is the sixteen sheet large chart and index sheet of the whole of the West Indies. The rest of the atlas consists of charts of the Atlantic Islands and the British Channel, as well as individual maps and charts of seventeen islands in the West Indies. Twenty seven pages of text gives the sources for the maps and charts,

and a historical account of the West Indies. Three of the large chart maps also appeared in the American Atlas. Comparing the two Florida sheets in this atlas to the same sheets in the 1775 American Atlas, numerous changes to the coast lines and other features appear. That would indicate that Sayer updated the charts as the atlas was reissued - Phillips shows issues of 1775, 1781, 1787, 1794, 1796, 1807, and 1818. With the 1794 and later editions, 20 maps are added of various additional islands. Sayer and Bennet also published in 1775 a smaller version of this atlas called "The West India Islands: From Actual Survey and Observations..." that consisted of the same text, a general chart of the Islands, and the same sixteen or seventeen (depending on the edition) charts of the islands that appear in the larger version (P3942). Finally, Jefferys himself published in 1762 "A Description of the Spanish Islands and Settlements on the Coast of the West Indies" which was issued in quarto, with a general chart and 32 maps and plans of harbors and towns (P3941). Pub List No: 4723.000 Pub Type: Regional Atlas Pub Maps: 40 Pub Height cm: 55 Pub Width cm: 41 Image No: 4723034

Institution: Rumsey Collection

Barbadoes, Surveyed by William Mayo, (19) 1775, Mayo/Jefferys, two black and white photocopies -- 48 by 65 cm., and 46 by 62 c.m..

Information from the catalogue of the British Library:

Barbadoes, surveyed by William Mayo. Engraved and improved by Thomas Jefferys .. [Scale,] statue miles, 4[= 100 mm..]. (In The West India Atlas .. by T. Jefferys, etc.) 475 by 615 mm. R. Sayer: London, 1775. Fol. 118. f. 14.

[Another edition] Laurie and Whittle: London, 1794. MAPS 23.e.4.(1.)

Improved edition. R.H. Laurie: London, 1848. 82350. (8.)



BONAIRE

<u>Carte de L'Ise de Bon-Aire</u>, (20) 1866, Conradi, coloured photograph, 41 by 51 cm..

Information from the map and from the University of Leiden map catalogue:

Carte de L'Ile de Bon-Aire, dressée au mois d''Octobre 1866 d'après les orders du Gouverneur de Curaçao A Conradi, sous-Lieutenant, son aide-de-Camp, E.E. Yarman, employe à Bon-Aire. Portef. 63, No. 47.

CARRIACOU (an island, part of Grenada)

<u>New and Accurate Map of the Island Carriacou in the West Indies</u>, (21) 1784, after a map by Fenner, black and white facsimile, 40.5 by 50.5 cm.

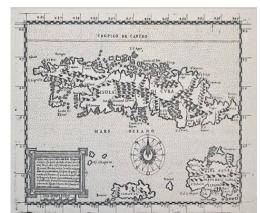
CUBA

Isola Di Cuba, (22) 1564, di Furlani, black and white photocopy, 18 by 24 cm. (two copies).

Record from catalogue of the British Library:

System number 004825692 Cataloguing level Minimal record Title <u>L'Isola_Cuba è più settẽtriõal' della Spagnola, etc. [By P. di Furlani]</u> Publisher/year <u>[Venice], [1564?]</u>

16







Carta Maritima de la Isla de Cuba, (23) 1783, Lopez, black and white photocopy, west sheet, 37 by 41 cm..

Information from the catalogue of the British Library:

004825754 *System number Cataloguing level* Minimal record Title Carta Maritima de la Isla de Cuba ... Por Don J. Lopez. Madrid. 1783. *Publisher/year Physical descr.* 2 Sh. CUBA (Coasts) - -- Maps and charts -- 1783. *Subject* Added name López, Juan. Holdings (All) Details Holdings note Map Collections Maps 143.d.12.(7.) [Another copy] Shelfmark Maps * 80510.(4.) Maps 143.d.12.(7.) Shelfmark 912.7291 ddc Geographic class.

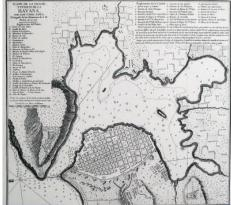


<u>A Plan of the City and Harbour of Havana</u>, (24) 18th century, Milton, black and white, photocopy, 57 by 41 c.m.. Although this item does not appear in the British Library on-line catalogue, the photocopy was purchased from the British Library. The map is found in the King's Topographic Collection, volume 123, no. 22.

Plano de la Ciudad y Puerto de la Havana, (25) por Don T. Lopez, Madrid, 1785. Three copies: black and white photocopy (18 by 25 cm.); black and white photocopy (37.5 by 41 cm.); and black and white photograph (37.5 by 41 cm.).

Note: although this map is listed in the British Library printed catalogue (1967), it is not documented in the BL on-line integrated catalogue. Nonetheless, the copies in the York collection were purchased from the British Library (Maps 143.d.12.(9)).

The following description of the map is copied from Cartografia del siglo XVIII: Tomás López en la Real Academica de la Historia, Madrid, 1997.



168. LA HABANA (CUBA) (PUERTOS). CARTAS NÁUTICAS. 1785

Plano de la Ciudad y Puerto de La Havana / Por Don Tomás López, Geógrafo de los Dominios de S. M. — Escala (ca. 1: 12,500), 1000 varas castellanas (= 6,7 cm), — Se hallará en Madrid, con todas las obras del Autor y las de su Hijo, en la Calle de Atocha, frente de la Aduana vieja : (Tomás López), 1785, 1 casta náutica : grab., col.; 36,8 x 39,5 cm.

En el ángulo superior derecho nota sobre las fuentes manejadas para la formación del «Plano de esta ciudad y puerto»: Tomás Jefferys, Bellin y «algunos manuscritos nuestros». Seguramente también manejó el plano manuscrito de Andrés Reggio, regalado a la Academia por el académico Benito Gayoso en 1773 (veise n." 168).

Orientado con torre, con el N al O de la carta. — Sondas, arrecifes y bajos arenales, Costa sombreada. Arbolado y zonas de cultivo.

En: Mapas de América, pertenecientes a la Real Academia de la Historia, Madrid, [1791], n.º 11. Impreso en papel verjurado e iluminado a la aguada en verde.

Presenta una carta náutica del puerto de La Habana y un plano detallado de su ciudad fortificada. En el ángulo superior izquierdo tabla explicativa de los principales puntos del puerto identificados en la carta por clave alfabética. «Nota: los números de la Sonda son brazas Castellanas de agua, la que aumenta en las mayores mareas 3 pies». En el ángulo superior derecho «Explicación de la Ciudad», con relación de edificios localizados en el plano por clave numérica.

En el ángulo superior derecho anotado en tinta de bugalla: «11».

Aunque no consta en los Libros de Actas, cabe suponer que Tomás López lo regalase a la Academia para incluirlo en el Atlas.

R. 862. Sign. C/Atlas A, 11

<u>Carta Topografica de la Isla de Cuba</u>, (26) 1847, A.H. Dufour, Delaurue and Cereghetti (publishers), black and white photocopy, 91 by 63 cm.

Documentation from the on-line catalogue of the Tropenmuseum (Royal Tropical Institute, Amsterdam, Netherlands. C1.1.417-650).

Type Map A.H. Dufour Author(s) Publisher Paris: Maison Aumont Pub. year 1847 Survey date 1847 Scale [ca. 1:1.417.650] *Coordinates* W 085°00' - W 073°30' / N 024°00' - N 019°00' Pag. and ill. 1 map: colour; 67 x 107 cm *Notes Includes statistical information and distance table* Inset: Plano de la Habana. - 1 city map. - Includes index Inset: Sta. Maria de Puerto Principe. - 1 city map. - Includes index Inset: Trinidad. - 1 city map. - Includes index Inset: Santiago de Cuba. - 1 city map. - Includes index Language Spanish Kevwords topographic maps city maps cuba Acc. number 548171 Request info KIT Library - Available: K 00189 Cuba KZ (Not for loan)

Information from the catalogue of the British Library:

Citation/references British Museum, Catalogue of Maps, Prints, Drawings, etc., forming the geographical and topographical collection attached to the Library of his late Majesty King George the third, etc., London, 1829. Ownership Copy at Maps K.Top.123.19. Part of King George III's Topographical Collection. Donated to the nation by George IV.



Subject CUBA <u>- -- Maps and charts -- 1564.</u> Added name <u>George III, King of Great Britain, 1738-1820, former owner.</u>

<u>George IV, King of Great Britain, 1762-1830, donor.</u> Holdings (All) <u>Details</u> Shelfmark Maps K.Top.123.19.

CURACAO

Insula Curacao, (27) 1640, Visscher. One black and white photograph (37 by 50 cm.); and one coloured facsimile (34 by 47 cm.).

Information from the Map Library at the University of Leiden. Additional information about Visscher from Marijke Donkersloot-de Vrij, <u>Repertorium Van Nederlandse kaartmakers: 1500-1900</u>, Utrecht, 2003.

<u>Insula Curacao</u>. Korte Beschryvinge van het Eylandt Curacao, van alle fijne Havenen, Bayen, Lacken, Vruchten ende Vee. C. Visscher, cartographer; c. 1640. Portef. 63, No. 21.



Visscher (Piscator?), Nicolaas (Nicolaus) I (ook: Claes Jansz. Visscher de Jonge) Amsterdam, 1618 - Amsterdam, 1679

Graveur, drukker-uitgever. Enige zoon van Claes Jansz. V., wiens bedrijf hij in 1652 voortzet. Werkzaam in Amsterdam: Kalverstraat, bij de Dam (1652-1679). In 1664 lid geworden van het boekverkopersgilde. Voor al zijn kaarten voor het eerst octrooi verkregen bij de Staten van Holland in juli 1677; privilegevermelding op de kaarten kan daardoor een dateringshulpmiddel voor de meestal ongedateerde Visscherkaarten. Hij was vooral aktief als uitgever van atlassen, maar gaf ook belangrijke losse kaarten uit.. Na zijn dood werd hij opgevolgd in het bedrijf door zijn zoon Nicolaas II. Curacao, (28) 1715, van Keulen. Two copies: black and white photocopy (59 by 50 cm.), and black and white photograph (59 by 50 cm.).

Information from the catalogue of the University of Leiden Map Library:

grood, als ooi / [door] Gera Author Imprint Nieuwen Brug	Nieuwe afteekening van het eyland Curacao vertoonende alle desselfs geleegentheeden : haven van St. Anna en 't Fort Amsterdam int k hoe sig dit eyland uyt der zee vertoont rd van Keulen Keulen, Gerard van Tot Amsterdam : by Gerard van Keulen Aan de gh, 1715, [ca. 1715] inter Keulen, Gerard van
1	
	r. 1 krt : kopergravure ; 52 x 60 cm
	[ca. 1:110.000]
Note	2 schaalstokken. o.a. 3 Duytsche mijlen 15 in een graad (= 13,7 cm)
Note :	'T Fort Amsterdam en 't inkoomen van Baya St. Anna Geleegen op 't eyland
Curac	<i>ao</i>
Note	Beschreven in: Koeman, Atlantes Neerlandici IV, p. 377 [255]
	Met previlegie
	Noordoost boven
	Met kustprofielen
Note	Met rent: 'T Fort Amsterdam voor aan de Bay St. Anna
Noie	Mei preni. T Port Amsterdam voor dan de Bay St. Anna
Discipline	74.26 = geography of Central and South America
-	Kustprofielen
Subject: geo (1 0
0 0	(dut) Curação
Subjeci. geo (

<u>Curacao from the Dutch Originals of Van Keulen</u>, (29) 1775, photocopy, black and white, 48 by 62 cm.

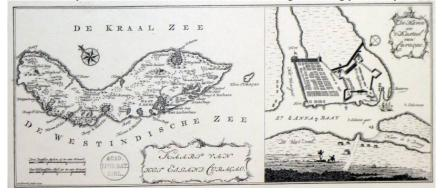
information from the catalogue of the British Library:

System number	004826125
Cataloguing level	Minimal record
Title	Curaçao, from the Dutch originals of Gerard
van Keulen [Scale,] Sea leagues 3[= 110 mm]
Cartographic data	[Scale,] Sea leagues $3[= 110 \text{ mm}]$.
Publisher/year	London : R. Sayer, 1775.
Physical descr.	620 x 470 mm. fol.
note (In: Th	he West India Atlas By T. Jefferys, etc)
Subject CURA	ÇAO, West Indies (Island) 1775.



Other editions	[Curaçao, from the Dutch originals of Gerard van Keulen [Scale,] Sea leagues 3[= 110 mm]] London: Laurie & Whittle, 1794 [Curaçao, from the Dutch originals of Gerard van Keulen [Scale,]
Sea leagues	.3[= 110 mm] 1869
Related item	Other edition available: [Curaçao, from the Dutch originals of Gerard van
	Keulen [Scale,] Sea leagues $3[= 110 \text{ mm}]$]
Related item	Other edition available: [Curaçao, from the Dutch originals of Gerard van
	Keulen [Scale,] Sea leagues $3[= 110 \text{ mm}]$]
Holdings (All)	Details
Shelfmark	<i>118.f.14</i> .

<u>Kaart van het Eiland Curacao</u>, (30) 1779, Dutch. Black and white photograph from the University of Leiden (13 by 30 cm.); and a black and white photocopy (13 by 29 cm.).



Detailed information not available. The map is in two parts: a map, in Dutch, of Curacao; and a map view of the fortress and capital city, Willemstad ("De Haven en 't kasteel van Curacao"). University of Leiden Map Library catalogue no.: Port. 63; N. 25.

De Haven van Curacao (The Harbour in Curacao), (31) 18-19th century, R.F. van Raders, photocopy of engraving, black and white, 41 by 60 cm.. A view of the harbour. Source unknown.



Kaart van het Eiland Curacao, (32) 1817, photocopy, black and white, 38 by 52 cm. (2 copies).

Information from the catalogue of the British Library:

004826128 System number *Cataloguing level* Minimal record Title Atlas der Overzeesche Bezittingen van Zijne majesteit den Koning der Nederlanden. Kaart van het Eiland Curaçao. Plan van het Fort Amsterdam op Curaçao. Publisher/year 1817. *Subject* CURAÇAO, West Indies (Island) -- 1817. Holdings (All) Details Shelfmark Maps 13.e.6.



<u>Kaart van het Eiland Curacao</u>, (33) 1836, van Keulen. Two copies: coloured photograph (41 by 48 cm.) (Leiden Map Library catalogue number Portef. 63, No. 32,33); and black and white photocopy (40 by 47 cm.).

Description from the University of Amsterdam Library:

Description Curaçao1836.png Kaart van het eiland Curaçao: benevens een plan van de stad en haven / alles volgens de laatste oorspronklijke waarnemingen en opmetingen te zamengesteld, 1836; verbeterd in 1838; naar de teekening van R.F. van Raders ; gegraveerd door Dl. Veelwaard Junior, Te Amsterdam : by de Wed. Gerard Hulst van Keulen, 1838 Nederlands: Kaart van Curaçao in 1836. English: Map of Curaçao in 1836. 1836, 1838 Date Source University of Amsterdam Library R.F./van Raders, Dl. Veelwaard jr. Author



DOMINICA

Dominica, (34) 1775, Jefferys, black and white photocopy, 47.5 by 62 cm. (2 copies)

Information from the catalogue of the British Library:

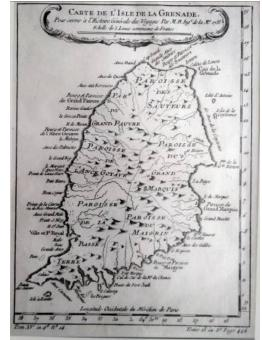
System number 004829404 *Cataloguing level* Minimal record Title Dominica, from an actual survey ... Scale of miles, 6[= 120 mm]*Cartographic data* Scale of miles, 6[= 120 mm]. Publisher/year London : R. Sayer, 1775. Physical descr. 500 x 630 mm. fol. **Ownership** Copy at 118.f.14. Part of King George III's Topographical Collection. Donated to the nation by George IV. note (In: The West India Atlas ... By ... Thomas Jefferys, etc) British Museum, Catalogue of Maps, Prints, *Citation/references* Drawings, etc., forming the geographical and topographical collection attached to the Library of his late Majesty King George the third, etc., London, 1829. *Subject* DOMINICA -- 1775. Added name George III, King of Great Britain, 1738-1820, former owner. George IV, King of Great Britain, 1762-1830, donor. [Dominica, from an actual survey ... Scale of miles, 6[= 120 mm]] Other editions (Uk)MP17.0000040959.1 London: R.H. Laurie, 1868 *Related item Other edition available:* [Dominica, from an actual survey ... Scale of miles, 6] = 120 mm]] Holdings (All) Details 118.f.14. Shelfmark Geographic class. 912.729841 ddc

GRENADA

Carte de L'Isle de la Grenade, (35) 1758, Bellin, black and white photograph, 22 by 28 cm.

Information from the catalogue of the Old Print Shop:

Item Number:	24988
Title:	Carte de L'Isle de la Grenade.
Artist:	Jacques Bellin
Category:	Maps
Location:	West Indies/Caribbean
Publisher:	Published by Jean Francois de La
	Harpe, Paris.
Medium Used:	Copper plate engraving,
Year:	1758, 1780.
Size:	8 3/8 x 6 1/8" (211 x 155 mm) plus
	margins.
Additional Info:	A nicely detailed map by Bellin for La
v	Harpe's "Abrege de l'Histoire generale
	des voyages". A French produced,
	small sized atlas that depicts many
	parts of the known world.
	1 0

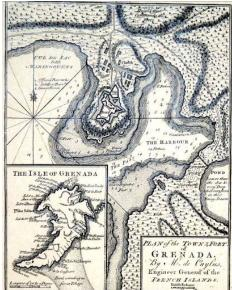


And a similar map described in the catalogue of the British Library:

004853734 System number *Cataloguing level* Minimal record Carte de l'Isle de l Grenade. Dressée ... par le Sr. Bellin. Title Publisher/year [Paris], 1760. GRENADA, Windward Islands - -- Maps and charts -- 1760. Subject Holdings (All) Details Shelfmark Maps 147.e.8. Request Geographic class. 912.7298 ddc

Plan of the Town and Fort of Grenada, (36) 1762, Caylus, photocopy (18 by 23 cm.).

Information from the David Rumsey Historical Map Collection:



Collection: David Rumsey Historical Map Collection Author: Caylus, Anne Claude Philippe, comte de, 1692-1765; Jefferys, Thomas Date:1760 Short Title:Grenada. Publisher: Thomas JefferysLondon Type:Book Map Obj Height cm:32 Obj Width cm:24 Scale 1:3,800 Note: Engraved map with inset. Relief shown by hachures; depths by soundings. Shows buildings, fortifications, etc. Reference: Phillips. Maps of America, p. 303; Cf. LC Maps of North America, 2104. Country: Grenada City:Saint George's (Grenada) Full Title: Plan of the town and fort of Grenada, by Mr. de Caylus, Engineer General of the French Islands. (with) The Isle of Grenada. T. Jefferys, sculp. (1760) List No:4796.016 Page No:(pt. 2, opp. p. 156) Series No:18 Publication Author: Jefferys, Thomas Pub Date:1760 Pub Title: The natural and civil history of the French dominions in North and South America. Giving a particular account of the climate, soil, minerals, animals, vegetables, manufactures, trade, commerce, and languages ... Illustrated by maps and plans of the principal places, collected from the best authorities, and engraved by T. Jeffervs, Geographer to his Royal Highness the Prince of Wales. Part I. Containing a description of Canada and Louisiana. London, Printed for Thomas Jeffervs at Charing-Cross. MDCCLX. Pub Reference: Howes J83; Streeter 128; Sabin 35964; P-Maps (lists all 18 maps); Stevens and Tree 27(b), 51(a), 66 (b); Clark I:263; Ristow p25-28 (Samuel Holland). Pub Note:See note field above. Pub List No:4796.000 Pub Type: Geography Book Pub Maps:18 Pub Height cm:36 Pub Width cm:23 Image No:4796016 Institution: Rumsey Collection **Ownership Statement: Copyright 2006**

Carte de L'Isle de la Grenade Cedee a la Grande Bretagne par le dernier Traite de Paix,

(37) 1775, Jefferys. Two copies: photocopy, 48 by 62 cm.; and coloured facsimile, 44 by 57 cm..

Information from the David Rumsey Collection:

Full Title: Carte de l'Isle de la Grenade, cedee a la Grande Bretagne par le dernier Traite de Paix. Grenada divided into its parishes, surveyed by order of his excellency Governor Scott, and engraved by Thomas Jefferys, Geographer to the King. London, printed for Robt. Sayer, Map & Printseller, no. 53 in Fleet Street, as the Act directs, 20 Feby. 1775

Author: Jefferys, Thomas

Date: 1775



This historical cartographic image is part of the David Rumsey Historical Map Collection, www.davidrumsey.com, a large collection of online antique, rare, old, and historical maps, atlases, globes, charts, and other cartographic items. Read more about the Collection. Or you can view the entire David Rumsey Map Collection in Insight.

Full David Rumsey Map Collection Catalog Record:

Author: Jefferys, Thomas

Date: 1775

Short Title: Carte de l'Isle de la Grenade. Grenada divided into its parishes.

Publisher: London: Sayer and Bennett.

Type: Atlas Map

Object Height cm: 47

Object Width cm: 62

Scale 1: 70,000

Note: Engraved map. Shows buildings, fortifications, roads, etc. Relief shown by hachures; depths by soundings. Place names in French; scale statement and geographical note in English. Oriented with north toward left.

Reference: NMM 360 (1775 edition), 366 (1796 edition); P2701 (1787 edition), P2702 (1794 edition)

Country: Grenada

Full Title: Carte de l'Isle de la Grenade, cedee a la Grande Bretagne par le dernier Traite de Paix. Grenada divided into its parishes, surveyed by order of his excellency Governor Scott, and engraved by Thomas Jefferys, Geographer to the King. London, printed for Robt. Sayer, Map & Printseller, no. 53 in Fleet Street, as the Act directs, 20 Feby. 1775

List No: 4723.037

Page No: XIII

Series No: 42

Published In: The West-India atlas: or, a compendious description of the West-Indies: illustrated with forty one correct charts and maps, taken From actual surveys. Together with an historical account of the several countries and islands which compose that part of the world.

Publication Author: Jefferys, Thomas

Publication Date: 1788

Publication Reference: cf NMM 360 (1775 edition), 366 (1796 edition); P2701 (1787 edition).

Publication Note: This is a superb atlas of the West Indies and a companion atlas to Jeffery's American Atlas also first issued in 1775. The latest date on the charts in this copy is 1788 (The *Cape Verd Islands). There is a beautifully illustrated title page that precedes the main title page,* which reads "The West Indian Atlas..." Jefferys died in 1771; Sayer and Bennet acquired his materials in preparation for this atlas, and published the atlas posthumously under his name (as they did with the American Atlas) in 1775. The heart of this atlas and the most detailed part is the sixteen sheet large chart and index sheet of the whole of the West Indies. The rest of the atlas consists of charts of the Atlantic Islands and the British Channel, as well as individual maps and charts of seventeen islands in the West Indies. Twenty seven pages of text gives the sources for the maps and charts, and a historical account of the West Indies. Three of the large chart maps also appeared in the American Atlas. Comparing the two Florida sheets in this atlas to the same sheets in the 1775 American Atlas, numerous changes to the coast lines and other features appear. That would indicate that Sayer updated the charts as the atlas was reissued - Phillips shows issues of 1775, 1781, 1787, 1794, 1796, 1807, and 1818. With the 1794 and later editions, 20 maps are added of various additional islands. Sayer and Bennet also published in 1775 a smaller version of this atlas called "The West India Islands: From Actual Survey and Observations..." that consisted of the same text, a general chart of the Islands, and the same sixteen or seventeen (depending on the edition) charts of the islands that appear in the larger version (P3942). Finally, Jefferys himself published in 1762 "A Description of the Spanish Islands and Settlements on the Coast of the West Indies" which was issued in quarto, with a general chart and 32 maps and plans of harbors and towns (P3941).

Publication List No: 4723.000

Publication Type: Regional Atlas

Publication Maps: 40

Publication Height cm: 55

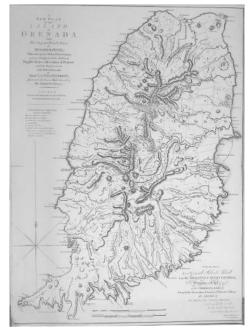
Publication Width cm: 41

<u>A New Plan of the Island of Grenada</u>, (38) 1780, Paterson and Faden, black and white photocopy, 60 by 84 cm.

Information from the catalogue of the British Library:

System number004853737Cataloguing levelMinimal recordTitleA New Plan of the Island of Grenada from the originalFrench Survey of M. Pinel. Taken in 1763 by order of government,
and now published with the addition of English names, alterations
of property and other improvements to the present year 1780,
by Lieut. Daniel Paterson, etc. To His Excellency Lieut.
General Robert Melvill, late His Majesty's Captain General,
Governor in Chief &c. of the ceded islands of Grenada, is the
Grenadines ... this plan of the Island of Grenada is ...
inscribed by ... Danie l Paterson.
Scale of British statute miles ... 3[=190 mm]

495 x 807 mm.



Ownership Copy at Maps K.Top.123.112.a. Part of King George III's Topographical Collection. Donated to the nation by George IV.

Scale of British statute miles ... 3[= 190 mm].

Citation/references British Museum, Catalogue of Maps, Prints, Drawings, etc., forming the geographical and topographical collection attached to the Library of his late Majesty King George the third, etc., London, 1829.

Subject GRENADA, Windward Islands - -- Maps and charts -- 1780. Added name PATERSON, Daniel.

William Faden, Feby. Ist, 1780.

PINEL, .

Cartographic data

Publisher/year Physical descr.

George III, King of Great Britain, 1738-1820, former owner.

George IV, King of Great Britain, 1762-1830, donor.

Other editions Link[A New Plan of the Island of Grenada from the original French Survey of M. Pinel. Taken in 1763 by order of government, and now published with the addition of English names, alterations of property and other improvements to the present year 1780, by Lieut. Daniel Paterson, etc. To His Excellency Lieut. General Robert Melvill, late His Majesty's Captain General, Governor in Chief &c. of the ceded islands of Grenada, is the Grenadines ... this plan of the Island of Grenda is ... inscribed by ... Danie l Paterson. Scale of British statute miles ... 3[= 190 mm]] August Ist, 1796 (Uk)MP17.0000062045.1

[A New Plan of the Island of Grenada from the original French Survey of M. Pinel. Taken in 1763 by order of government, and now published with the addition of English names, alterations of property and other improvements to the present year 1780, by Lieut. Daniel Paterson, etc. To His Excellency Lieut. General Robert Melvill, late His Majesty's Captain General, Governor in Chief &c. of the ceded islands of Grenada, is the Grenadines ... this plan of the Island of Grenda is ... inscribed by ... Danie l Paterson. Scale of British statute miles ... 3[= 190 mm]] London: J. Wyld, 1825 (Uk)MP17.0000062045.2

Related item Other edition available: [A New Plan of the Island of Grenada from the original French Survey of M. Pinel. Taken in 1763 by order of government, and now published with the

addition of English names, alterations of property and other improvements to the present year 1780, by Lieut. Daniel Paterson, e

Related item Other edition available: [A New Plan of the Island of Grenada from the original French Survey of M. Pinel. Taken in 1763 by order of government, and now published with the addition of English names, alterations of property and other improvements to the present year 1780, by Lieut. Daniel Paterson, e

Holdings (All) Details Shelfmark Maps K.Top.123.112.a. Geographic class. 912.7298 ddc

GUADELOUPE

La Guadeloupe, (39) 1753, Le Rouge, black and white photocopy, 42 by 58 cm. (see handwriting by officials of George III?).

Information from the catalogue of the British Library:

System number 004854162 *Cataloguing level* Minimal record *Title La Guadeloupe, par le Rouge.* Publisher/year 1753. *Ownership* Copy at Maps K.Top.123.90. Part of King George III's Topographical Collection. Donated to the nation by George IV. *Citation/references* British Museum, Catalogue of Maps, Prints, Drawings, etc., forming the geographical and topographical collection attached to the Library of his late Majesty King George the third, etc., London, 1829. GUADELOUPE, West Indies (Island) - -- Maps and charts -- 1753. Subject Added name LE ROUGE, Georges Louis. George III, King of Great Britain, 1738-1820, former owner. George IV, King of Great Britain, 1762-1830, donor. Holdings (All) Details Shelfmark Maps K.Top.123.90. 912.729 ddc Geographic class.

Plan of the Town of Basseterre, the Capital of Guadaloupe, (40) 1760,

Jefferys, black and white photocopy (two copies), 23 by 33 cm.

Information from LUNA Commons Collections:





Collection: JCB Archive of Early American Images Accession number:08570 Record number:08570-7 JCB call number: D760 J46n / 2-SIZE Image title: Plan of the Town of Basse Terre the Capital of Guadaloupe from an Authentic Survey. Creator 1: Thomas Jefferys Creator 1 dates: d. 1771 Creator 1 role: sculp. Place image published: [London] Image publisher: [Thomas Jefferys] Image date: [1760] Image function: fold-out map; part 2, following p. 106 Technique:engraving Image dimension height: 32.4 cm. Image dimension width: 22.8 cm. Page dimension height: 35.8 cm. Page dimension width: 33.3 cm. *Materials medium:ink Materials support:paper* Languages: English Description: Map of the town of Basse Terre, capital of Guadeloupe. Cartographic elements include compass rose, scale, topographical details, location of fortifications, specific buildings (especially those owned by religious orders), and plots of land belonging to plantations (?). Source creator: Jefferys, Thomas, d. 1771 Source Title: The natural and civil history of the French dominions in North and South America. ... Illustrated by maps and plans of the principal places, collected from the best authorities, and engraved by T. Jefferys, ... *Source place of publication:London* Source publisher: Printed for Thomas Jefferys at Charing-Cross. Source date: MDCCLX. [1760] notes: The city of Basse-Terre is located on the island of Basse-Terre, the western part of Guadeloupe in the Lesser Antilles. The city was founded in 1643. *Time Period:1751-1800* Subject Area: Geography, maps, city views and plans geographic area: Caribbean Islands Subject headings: Basse-Terre (Guadeloupe)--Maps *Owner and copyright: ©John Carter Brown Library, Box 1894, Brown University,* Providence, R.I. 02912 Image ID:9490004 Resolution Size:7 Format:SID Media Type:Image File Name:09497004.sid Width: 5574 Height: 6278

JAMAICA

Jamaica, (41) c. 1590, Poracacchi, coloured photograph of black-and-white map, 26 by 19 cm..

Information from catalogue of the British Library:

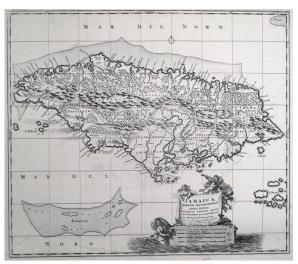
System number	014856613	Lachar Lachar Lachar
Cataloguing level	Full record	But
Author - personal	LinkPorcacchi, Thomaso, ca. 1530-1585?	2 Education Annual
Title Iamaica.		1 senses
Cartographic data	Scale not given.	Santa tit a single
Publisher/year	[Venetia, 1590].	and and a station
Physical descr.	1 map : b&w ; 10.5 x 14 cm.,	Bunta del and Standard Aguasa 200
on sheet 30 x 19 cm.		La La Contraction
Other formats	Also available as electronic reproduction.	20 GS Aunos
London: The British	Library [2007-2009]	
Copy note Copy	at Maps C.48.d.64., p.175.	
Subject Jama	ica Maps Early works to 1800.	
Antill	es, Greater Maps Early works to 1800.	
Collection subset	Scanned maps and views	
Added name Porro	o, Girolamo, 1520-1604.	
-	l'lsole più famose del Mondo, descritte da Th	
Castiglione, Arretine	o, e intagliate da Girolamo Porro, Padovano	[With charts inset in the text]]
Holdings (All)	Details	
Shelfmark Maps		
Digital Object	1 510	on: jpg, Object Size: 219 KB,
Last Update: 16/06/2	2009] Iamaica.	



Jamaica, Americae Septentrionalis Ampla Insula, (42) c. 1670, Visscher, Shenk, black and white photocopy, 51.5 by 59.5 cm..

Information from the catalogue of the British Library:

System number	004866916
Cataloguing level	Minimal record
Title Jamaica, Americae Septentrionalis ampla Insula	
per N. Visscher.	
Publisher/year	Amst[elodami] Bat[avorum], [1700?]
Subject JAMA	<i>ICA Maps and charts 1700.</i>
Holdings (All)	Details
Holdings note	Map Collections Maps * 80710.(7.)
[Another copy, coloured]	
Shelfmark Maps	* 80710.(6.)
Shelfmark Maps	* 80710.(7.)
Geographic class.	912.7292 ddc

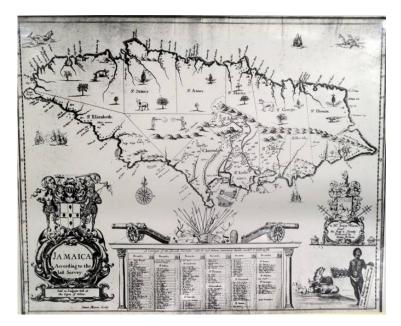


Novissima et Accuratissima Jamaicae, (43) 1671, Ogilvie, black and white photograph, 45 by 56 cm.

Information from the catalogue of the British Library:

System number 015531198 *Cataloguing level* Full record Author - personal Ogilby, John, 1600-1676. Title Novissima et Accuratissima Jamaicæ Descriptio, per Johannem Ogiluium Cosmographum Regium / F. Lamb sculp. Scala Miliarium Anglicorum, 20[= 61 mm]. *Cartographic data* Publisher/year [London : J. Ogilby, 1671]. Physical descr. 1 map : b&w ; 41.5 x 52 cm., on sheet 44 x 54 cm. General note Based upon a map completed in Jamaica in 1670 by order of Sir Thomas Modyford. Other formats Also available as electronic reproduction. London : The British Library, [2007-2010]. *Copy note Copy at 152.i.2. Between pp.336/sig.Kk2 v-337/sig.Kk3. Citation/references* British Museum, Catalogue of Maps, Prints, Drawings, etc., forming the geographical and topographical collection attached to the Library of his late Majesty King George the third, etc., London, 1829. Jamaica -- Maps -- Early works to 1800. *Subject* Scanned maps and views *Collection subset* Added name Montanus, Arnoldus, 1625?-1683. Lamb. Francis. *Related item* In: America, being the latest and most accurate description of the New World; containing the original of the Inhabitants, and the remarkable voyages thither: the conquest of ... Mexico and Peru, and other ... provinces and territories, with the several Europæn plantations in those parts; ... with a Holdings (All) Details Shelfmark 457.f.14. Shelfmark 648.b.24. Shelfmark 152.i.1. Geographic class. 912.7292 ddc Digital Object [Filename: 015531198a1 003614367.jpg, File Extension: jpg, Object Size: 106 KB, Last Update: 01/07/2010] Novissima et Accuratissima Jamaicæ Descriptio, per Johannem Ogiluium Cosmographum Regium / F. Lamb

Jamaica According to the Last Survey, (44) 1677, Wood, black and white photograph, 29.5 by 36 cm.



Note: I acquired this photographic copy from the National Library of Jamaica. That library's copy had been donated by Samuel Eliot Morison, the Harvard Professor who wrote the Pulizer-prize winning book, <u>Admiral of the Ocean Sea</u> (one of the primary histories of Christopher Columbus). In the course of his research, Morison re-sailed Columbus's routes through the Caribbean islands, having collected a series of historic maps at the Seville archives, among other sources.

Information from the catalogue of the John Carter Brown Library at Brown University, Boston. Note: the map described below is not identical to the map in the York collection, but it is an earlier or later edition of the same – and is nearly identical.

Collection: JCB Archive of Early American Images Accession number:8189 Record number:8189-36 JCB call number: Cabinet Blathwayt 36 Image title: A New Mapp of Jamaica. According to the last Survey. Creator 1:James Moxon Creator 1 role:sculp. Place image published:London Image publisher: Printed by James Moxon and Sold at his Shop in the Strand ... Image date:1677 *Technique:engraving, hand coloring* Image dimension height: 43.7 cm. Image dimension width: 53.1 cm. Page dimension height: 45 cm. Page dimension width: 56.5 cm. Materials medium: ink, colors Materials support:paper Inscription:verso: Moxon's Jamaica. Languages: English Description: Map of Jamaica. Cartographic elements include locations of settlements, bays, and rivers, degrees of latitude and longitude, sea banks, soundings, some topographical details, compass rose, and a scale. Settlements in the image are lettered for identification in key below. Decorative cartouche contains the coat of arms of Jamaica flanked by native Americans wearing feathered garments with bow and bowl of fruit. Dedicatory cartouche to Captain John Wood contains Wood's coat of arms [?]. Decorative elements include ships, sea monsters, military matériel such as cannons, flags, and drum, various animals such as horses, cattle, sheep, alligators, and pig, and plants such as the pineapple, along with a scene of warfare and naval warfare. Also includes a black man [slave] holding a bundle of sugar cane reeds. Description notes: One of four maps of Jamaica in the Blathwavt Atlas: this map is second in chronological order and is the Moxon version of John Man's second map. John Man was surveyor general of Jamaica from 1661 to his death sometime around 1671 (see 8189-35). The Blathwayt Atlas is a collection of 48 maps assembled between 1680 and 1685 as a reference atlas for the Office of Trade and Plantations, compiled by William Blathwayt, Secretary to the Lords of Trade and Plantations. Time Period:1651-1700 Subject Area: Artifacts, industry, and human activities; Flora and fauna; Indigenous peoples; Geography, maps, city views and plans geographic area: Caribbean Islands Subject headings: Caribbean area--Maps References: Black, J.D., ed. Blathwayt Atlas, vol. II, p. 186-196 Provenance/Donor: Acquired in 1911. Owner and copyright: ©John Carter Brown Library, Box 1894, Brown University, Providence, R.I. 02912

A Chart Describing Port Royal (Jamaica): Keys, Soundings, Rocks and Shoulds, (45) 1683,

Hack, manuscript map, coloured photograph. Two copies: 33 by 48 cm., and 22 by 28 cm..

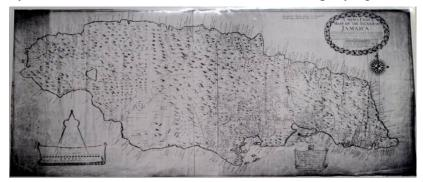
Information from the catalogue of the British Library:

System number 004986974 *Cataloguing level* Minimal record "A chart describing Port Royal, the keys, Title soundings, rocks, and shoulds;" drawnin 1683 by William Hack, and dedicated by him to Christopher Monk, second Duke of Albemarle, on a scale of 2 3/8 inches to a mile. *Cartographic data* Scale 1: 26 677. 2 3/8 inches to a mile. Publisher/year 1683. Physical descr. *Ms. On vellum 3 f. 3 in. x 2 f. 6 in.* 99 x 76 cm. PORT ROYAL, Jamaica -- 1683. Subject Details Holdings (All) Shelfmark Additional MS. 5414.5. Geographic class. 912.7292 ddc



<u>A New and Exact Mapp of the Island of Jamaica</u>, (46) 1684, Bochart/Knollis, black and white photograph, 21 by 49 cm.

Note: I acquired this photographic copy from the National Library of Jamaica. That library's copy had been donated by Samuel Eliot Morison (see note above accompanying the Wood, 1677 map).



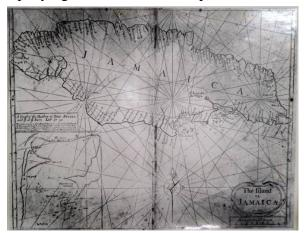
Information from the catalogue of the Library of Congress, U.S.A..

"Also acquired was A New & Exact Mapp of the Island of Jamaica, by Bochart & Knollis, printed in London for Charles Harper in 1684. This early large map of Jamaica was originally bound into the Laws of Jamaica, 1684 and contains extensive information on the physical, cultural and economic landscape of the island, one of the most important English colonies of the 17th century." <u>**The Island of Jamaica**</u>, (47) 1704?, Thornton, black and white photograph, 27 by 35 cm. Note: the National Library of Jamaica dates the map at 1690.

Note: I acquired this photographic copy from the National Library of Jamaica. That library's copy had been donated by Samuel Eliot Morison (see note above accompanying the Wood, 1677 map).

Information from the catalogue of the British Library:

System number 004866997 *Cataloguing level* Minimal record *Title The Island of Jamaica.* (A draft of the Harbor of Port Royall and of all the Kees.) [By J. Thornton?] Publisher/year [London], [1704?] Subject JAMAICA (Coasts) - -- Maps and charts -- 1704. Holdings (All) Details Shelfmark Maps C.27.d.10. Geographic class. 912.7292 ddc



A New Map of the Island of Jamaica, (48) c. 1715, Moll, coloured photograph, 22 by 28 cm.

Information from PAULUS SWAEN.COM, Antique maps, old prints, Medieval manuscripts, auction and gallery:

Publisher : MOLL, H. Title : A New Map of the Island of Jamaica.
Published in London 1717. Size : 7.1 x 10.1 inches. / 18.0 x 25.7 cm.
Colouring : Coloured. Description : Finely engraved map of
Jamaica showing towns, churches, sugar works, cotton works, indigo
works and cacao works. Rich nomenclature illustrating the coast.
Adorned with a compass rose and a small but decorative title block.

a. 7 cm. go pock. y mail argument y mail argument go y mail argument y mail argumen

<u>A Draught of the Harbours of Port Royal and Kingston</u>, (49) 1774, Long, black and white photocopy, 36 by 45 cm. Two copies.

Information from the catalogue of the British Library:

System number004871435Cataloguing levelMinimal recordTitleA Draught of the Harbours of Port Royal and Kingston.A Scale of Two Miles, 2[= 98 mm.] 1 June, 1774.Cartographic dataA Scale of Two Miles, 2[= 98 mm].Publisher/year1774.Physical descr.460 x 340 mm. 4°.Link note(In: "The History of Jamaica." [By Edward Long.] vol. 2. p. 102. no. X)



SubjectKINGSTON, Jamaica (Harbour) - -- Maps and charts -- 1774.Holdings (All)DetailsHoldings noteMap Collections 146.c.7-9. [Another copy]Map Collections G.4255-7. [Another copy]Shelfmark981.f.19-21.Shelfmark146.c.7-9.ShelfmarkG.4255-7.Geographic class.912.7292 ddc

Island of Jamaica Divided into Counties and Parishes, (50) 1774, Kitchin, black and white photocopy, 33 by 64 cm.. Three copies.

Information from the catalogue of the British Library:

History of Jamaica By Patrick Browne, M.D.") Prir Map Collections G.4255-7. [Another copy] Map Collections 146.h.2. [Another copy]	Pogr, ward Long.] vol. 2) A. Another copy.] (In "The Civial and Natural nted for the Author: London, 1756. fol
Map Collections 454.i.3.(26-2.) [Another copy Shelfmark 146.c.7-9.	'J
Shelfmark 981.f.19-21.	
Shelfmark G.4255-7.	
Shelfmark 146.h.2.	
Shelfmark 454.i.3.(26-2.)	
Geographic class. 912.7292 ddc	

Jamaica from the latest surveys, (51) 1775, Jefferys, London, black and white photocopy, 46 by 61 cm.

Information from the catalogue of the British Library:

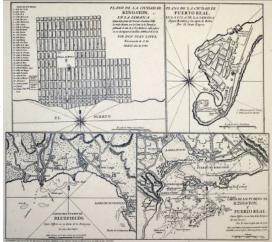
004866938 System number *Cataloguing level* Minimal record Title Jamaica from the latest surveys; improved and engraved by Thomas Jefferys. Statute miles, 30[= 100 mm]Statute miles, 30[= 100 mm]. *Cartographic data* Publisher/year London : R. Sayer, 1775. Physical descr. 630 x 460 mm. fol. **Ownership** Copy at 118.f.14. Part of King George III's Topographical Collection. Donated to the nation by George IV. (In: The West India Atlas ... By ... T. Jefferys, etc) note British Museum, Catalogue of Maps, Prints, Drawings, etc., forming the Citation/references geographical and topographical collection attached to the Library of his late Majesty King George the third, etc., London, 1829. Subject JAMAICA - -- Maps and charts -- 1775. Added name George III, King of Great Britain, 1738-1820, former owner. George IV, King of Great Britain, 1762-1830, donor. *Other editions* [Jamaica from the latest surveys; improved and engraved by Thomas *Jeffervs*. *Statute miles*, *30*[= 100 mm]] (*Uk*)*MP*17.0000073608.1 London: Laurie & Whittle, 1794 [Jamaica from the latest surveys; improved and engraved by Thomas Jefferys. Statute miles, 30[= 100 mm]] (Uk)MP17.0000073608.2 London: R.H. Laurie, 1820 [Jamaica from the latest surveys; improved and engraved by Thomas Jefferys. Statute miles, 30[= 100 mm]] (Uk)MP17.0000073608.3 1856 Related item Other edition available: [Jamaica from the latest surveys; improved and engraved *by Thomas Jefferys. Statute miles*, 30[= 100 mm]Related item Other edition available: [Jamaica from the latest surveys; improved and engraved by Thomas Jefferys. Statute miles, 30[= 100 mm]]Related item Other edition available: [Jamaica from the latest surveys; improved and engraved *by Thomas Jefferys. Statute miles*, 30[= 100 mm]Details Holdings (All) Shelfmark 118.f.14. Geographic class. 912.7292 ddc

Plano de la Ciudad de Kingston, Jamaica; Puerto Real, Bluefields, Carta de los Puertos de

Kingston y Puerto Real, (52) 1782, Lopez, black and white photocopy, 39 by 42 cm. (four separate maps printed on one sheet).

The following information from the catalogue of the British Library documents each of the four maps:

System number 004871427 *Cataloguing level* Minimal record Title Plano de la Ciudad de Kingston ... segun el proyecto del Coronel C. Lilly. Le trahe Bontein con la carta de la Jamayca publicado el año de 1753; y Bellin le copié y pusó en su descripcion de las Islas Antillas, el de 1758. Por Don J. Lopez. *Publisher/vear* LinkMadrid, 1782. KINGSTON, Jamaica (Town) -- 1782. Subject Holdings (All) Details Maps 143.d.12.(20.) Shelfmark Geographic class. 912.7292 ddc



System number004913865Cataloguing levelMinimal recordTitlePlano de la Ciudad de Puerto Real en la Isla de la Jamaica, segun Bontein y la Copia de

IttlePlano de la Cludad de Puerto Real en la Isla de la Jamaica, segun Bontein y la Copia deBellin. (Carta de los Puertos de Kingston y Puerto Real segun Jefferies.) Por Don J. Lopez.Publisher/yearMadrid, 1782.SubjectPORT ROYAL, Jamaica -- 1782.Holdings (All)DetailsShelfmarkMaps 143.d.12.(20.)Geographic class.912.7292 ddc

System number004805525Cataloguing levelMinimal recordTitleCarta del puerto de Bluefields, segun Jefferis en su Carta de Jamayca. Por Don J. Lopez.Publisher/year[Madrid], [1782?]SubjectBLUEFIELDS, Jamaica -- 1782.Holdings (All)DetailsShelfmarkMaps 143.d.12.(20.)Geographic class.912.7292 ddc

System number 004913865 *Cataloguing level* Minimal record Title Plano de la Ciudad de Puerto Real en la Isla de la Jamaica, segun Bontein y la Copia de Bellin. (Carta de los Puertos de Kingston y Puerto Real segun Jefferies.) Por Don J. Lopez. Publisher/year Madrid. 1782. Subject PORT ROYAL, Jamaica -- 1782. Holdings (All) Details Shelfmark Maps 143.d.12.(20.) Geographic class. 912.7292 ddc

<u>A Plan of Redberry Plantation</u> (53) (estate survey), parish of Clarendon, Jamaica, 1803, property survey, black and white photograph from the National Library of Jamaica, 17 by 24 cm..

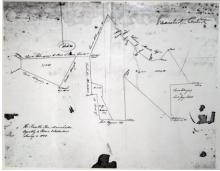
The Ramble Pen, Manchester (54) (estate survey), 1808, plantation

property survey, black and white photograph from the National Library of Jamaica, 19 by 24 cm..

<u>Mount Pleasant</u> (55) (estate survey), Jamaica, 18-19th century, black and white photograph from the National Library of Jamaica, black and white, 16 by 24 cm..

Geological Map of Jamaica, (56) 1898, hand-lettered manuscript map, compiled from Map by Sawkins and Brown with additional data by Robert T Hill. Black and white photocopy from the Archives of McGill University, Montreal, 77 by 33 c.m.









MARTINIQUE

L'Isle de la Martinique, (57) c. 1650, Mariette, black and white photocopy, 32 by 43 cm.

Information from the catalogue of the British Library:

System number 004887659 *Cataloguing level* Minimal record *Title L'Isle de la Martinique.* Publisher/year Paris : P. Mariette, [1650?] Copy at Maps K.Top.123.98. Part of King *Ownership* George III's Topographical Collection. Donated to the nation by George IV. Citation/references British Museum, Catalogue of Maps, Prints, Drawings, etc., forming the geographical and topographical collection attached to the Library of his late Majesty King George the third, etc., London, 1829. MARTINIQUE - -- Maps and charts -- 1650. Subject Added name PEYROUNIN, A. George III, King of Great Britain, 1738-1820, former owner. George IV, King of Great Britain, 1762-1830, donor. Holdings (All) Details Holdings note *Map Collections Maps* * 82420.(4.) [Another copy] *Map Collections Maps K.Top.123.98. [Another copy, coloured]* Maps * 82420.(3.) Shelfmark Shelfmark Maps * 82420.(4.) Shelfmark Maps K.Top. 123.98. 912.72982 ddc Geographic class.

Insula Matanino, Vulgo Martanico, (58) 1670-1700?, Visscher. Two copies: black and white photocopy (44 by 55 cm.); and black and white photograph (40 by 50 cm.).

Information from the catalogue of the British Library:

004887662 *System number* Minimal record *Cataloguing level* [Insula Matanino, vulgo Martanico; in lucem edita Title per N. Visscher] [Another edition] Edition British Museum, Catalogue of Maps, Prints, *Citation/references* Drawings, etc., forming the geographical and topographical collection attached to the Library of his late Majesty King George the third, etc., London, 1829. *Ownership* Copy at Maps K.Top.123.100. Part of King George III's Topographical Collection. Donated to the nation by George IV. Subject MARTINIQUE - -- Maps and charts -- 1700.

Added name George III, King of Great Britain, 1738-1820, former owner.





George IV, King of Great Britain, 1762-1830, donor. Related item Insula Matanino, vulgo Martanico; in lucem edita per N. Visscher [Amsterdam], [1700?] Related item Other edition available: Insula Matanino, vulgo Martanico; in lucem edita per N. Visscher. Holdings (All) Details Shelfmark Maps K.Top.123.100.

Additional information from the catalogue of Sanderus Antiquariaat.

Insula Matanino Vulgo Matanico - Visscher N., ca. 1678.

Copper engraving Size: 46 x 56cm (18 x 22 inches) Verso: Blank Condition: Old coloured.

From: Atlas Contractus Orbis Terrarum Praecipuas ac Novissimas Complectens Tabulas. Amsterdam, N. Visccher, 1656-77. (Koeman III, Vis5-8)

Carte de L'Isle de la Martinique, (142) 1733, Delisle, black and white photograph, 33 by 48 cm.

Information from the catalogue of the British Library:

System number	004887659	•
Cataloguing level N	linimal record	
Title L	'Isle de la Martinique.	-
Publisher/year P	aris : P. Mariette, [1650?]	F
Citation/references	British Museum, Catalogue of Maps,	-
5	Prints, Drawings, etc., forming the	18 230
	Geographical and topographical collection	-
	attached to the Library of his late Majesty King George the third,	
	etc., London, 1829.	
Ownership	Copy at Maps K.Top.123.98. Part of King George III's	
1	Topographical Collection. Donated to the nation by George IV.	
Subject	MARTINIQUE Maps and charts 1650.	
Added name	PEYROUÑIN, A.	
	George III, King of Great Britain, 1738-1820, former owner.	
	George IV, King of Great Britain, 1762-1830, donor.	
Holdings (All)	Details	
Holdings note	Map Collections Maps * 82420.(4.) [Another copy]	
Map Collections Maps	K.Top.123.98. [Another copy, coloured]	
Shelfmark Maps * 8	22420.(3.)	
Shelfmark Maps * &	2420.(4.)	
Shelfmark Maps K.	Top 123.08	

Isle de La Martinique, (59) 1742, Le Rouge, black and white photocopy, 23.5 by 31.5 cm..

Information from the catalogue of Antiquariat Beinhold Berg.:

Martinique

Title: Isle De La Martinique

Artist: Le Rouge, G.L.

Published: Paris, le Rouge,

Date: 1742

Size: [20,8 x 28,2 cm]

Technic: Copper engraving / Original color.



Description: Copper-engraving, handcolored in outline, when published. A fine engraved, detailed map on the island of Martinique in the Caribean. Villages, forts, mountains and bays all around the island are named.

Martinico, (82) 1775, Jefferys, coloured photograph, 33 by 48 cm.

Information from the catalogue of the British Library:

004887673 *System number* Cataloguing level Minimal record Title Martinico, done from actual Surveys and Observations, made by English Engineers ... By T. Jefferys ... [Scale,] 2 sea leagues[= 75 mm.] (Cul de Sac Royal). *Cartographic data* [Scale,] 2 sea leagues[= 75 mm]. Publisher/year London : R. Sayer, 1775. 610 x 460 mm. *Physical descr.* MARTINIQUE - -- Maps and charts -- 1775. Subject Added name JEFFERYS, Thomas.



Other editions [Martinico, done from actual Surveys and Observations, made by English Engineers ... By T. Jefferys ... [Scale,] 2 sea leagues[= 75 mm.] (Cul de Sac Royal)] London: Laurie & Whittle, 1794 (Uk)MP17.0000092564.1

[Martinico, done from actual Surveys and Observations, made by English Engineers ... By T. Jefferys ... [Scale,] 2 sea leagues[= 75 mm.] (Cul de Sac Royal)] 1798 (Uk)MP17.0000092564.2 [Martinico, done from actual Surveys and Observations, made by English Engineers ... By T. Jefferys ... [Scale,] 2 sea leagues[= 75 mm.] (Cul de Sac Royal)] [1876] (Uk)MP17.0000092564.3 Related item Other edition available: [Martinico, done from actual Surveys and Observations, made by English Engineers ... By T. Jefferys ... [Scale,] 2 sea leagues[= 75 mm.] (Cul de Sac Royal)] Holdings (All) Details Shelfmark Maps * 82420.(15.) Geographic class. 912.72982 ddc

Carta de la Isla de la Martinica, (60) 1781, Lopez, black and white photocopy, 30 by 32 cm.

Information from the catalogue of the Real Academia de la Historia:

Sección: General

Número de control: RAH20101000425

Título uniforme: <u>La Martinica (Pequeñas Antillas) (Isla).</u> <u>Mapas generales. 1781</u>

Título: Carta de la Isla de La Martinica [Material cartográfico] / Por D. Juan López, Pensionista de S. M.

Área de datos: Escala [ca. 1:245.100]. 15 Leguas Marinas, que se usan en España, Francia, e Inglaterra, de las que entran 20 en un grado [= 34 cm]

Publicación: Se hallará ésta con los míos, y los de mi Padre en Madrid Calle de las Carretas : [Juan López], año de 1781

Descripción física: 1 mapa : grab., col. ; 38 x 41,5 cm

Notas: Copia Digital. Real Academia de la Historia: 2010

López Gómez, Antonio y Manso Porto, Carmen, Cartografía del siglo XVIII. Tomás López en la Real Academia de la Historia, Madrid, Real Academia de la Historia, 2006, n.º 177, p. 422 A la izquierda escala gráfica en vertical junto a las latitudes. En la parte superior meridiano de origen: "Longitud Oriental del Pico de Teide". Márgenes graduados de 1º en 1º y de 5' en 5'. Orientado con torre en nudo de rumbos. Indica los cuatro puntos cardinales. Sondas, fondeaderos, bajos arenales y arrecifes. Relieve por montes de perfil. Costa iluminada a la aguada en verde, con abundante toponimia

Restaurado en 1997

En el ángulo inferior izquierdo cartela del título en cornucopia con marco oval moldurado Sumario: Presenta una carta náutica de la isla de La Martinica. En el ángulo superior derecho nota sobre el término "Cul de sac" o "Callejón sin salida", que en el mapa va abreviado con la palabra "callejón", y "Morne", que significa "Cabo elevado, o una Montaña pequeña que entra en el Mar". Más abajo "explicación de las señales" (molinos, habitaciones, anclajes, etc.)



En el ángulo superior derecho inserta larga nota sobre el trabajo ejecutado por diferentes astronómos para fijar la posición de la isla y sobre los mejores mapas realizados hasta el momento.Transcripción de ambas notas, de un ejemplar conservado en el Servicio Geográfico del Ejército, en Cartografía y relaciones históricas de Ultramar, t. IX, Grandes y Pequeñas Antillas, 2.ª parte, n.º 282, pp. 235-237

En el ángulo superior derecho anotado en tinta de bugalla: "20" Seguramente es el ejemplar regalado por Tomás López en junta académica de 28 de septiembre de 1781

Materia / geográfico: Atlas

Nombre jerárquico lugar: <u>Pequeñas Antillas-Martinica (Isla)</u>

Autores secundarios: López, Juan (1765-1825), Pensionista de S. M.

Tipo de publicación: Mapas

Ejemplares:

Real Academia de Historia. Colección: Departamento de Cartografía y Artes Gráficas. Signatura: C-Atlas A, 20. Nº de registro: 871

MONTSERRAT

Monteserrat N.E. 3 Miles, (61) undated, landscape print, coloured, facsimile, 68 by 12 cm.

Information from the catalogue of the National Maritime Museum picture library:



Makers:	<u>Andrews, W S</u> [artist] <u>Day & Son</u> [printers] <u>Dutton, Thomas Goldsworth [engraver]</u>
Made:	
Technique:	lithograph, coloured
Height:	271mm
Width:	703mm

NEW CALEDONIA

The Bay of Cal

The Scots Settlement in America called New Caledonia, (62) 1736, Moll, black and white photocopy, 27 by 22 cm.

Information from the David Rumsey Historical Map Collection:

Collection: David Rumsey Historical Map Collection Author: Moll, Herman, d. 1732 Date: 1736 Short Title: Scots settlement in America, New Caledonia. Publisher: Thos. Bowles and John Bowles London Type: Atlas Map *Obj Height cm:* GREAT THE 25 BAY *Obj Width cm:* 20 Scale 1: 90.000 Note: Hand col. engraved map. Relief shown pictorially; depths by soundings. Includes geographical note. Reference: Kapp. The early maps of Panama up to 1865, 44; Phillips. Maps of America, p. 465. Country: Panama Region: Caledonia Bay Region (Panama) Full Title: The Scots settlement in America called New Caledonia. A.D. 1699. Lat. 8-30 North. According to an original draught. By H. Moll Geographer. (Printed and sold by Tho: Bowles next ye Chapter House in St. Pauls Church yard, & I. Bowles at the Black Horse in Cornhill, 1736?) List No: 5580.060 Page No: 60 Series No: 62 **Publication** Author:

Moll, Herman, d. 1732 Pub Date: 1736 Pub Title:

Atlas minor: or a new and curious set of sixty-two maps, in which are shewn all the empires, kingdoms, countries, states, in all the known parts of the earth; with their bounds, divisions, chief cities & towns, the whole composed & laid down agreable to modern history. By Herman Moll, Geographer. (3rd ed.) London, Printed for Thos. Bowles in St. Pauls Church Yard & John Bowles at the Black Horse in Cornhill (1736?)

Pub Reference:

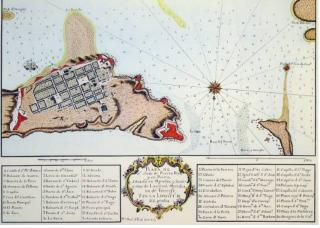
Phillips, 585; Tooley. Dictionary of mapmakers, p. 444; Tooley. Maps and mapmakers, p. 55; Tyacke. London map-sellers, 1600-1720, pp. 122-123. Pub Note:

Contains 62 hand col. double-page engraved maps (10 folding). Contemporary ink inscription on front blank endpaper. Newer full polished calf with original gilt-lettered red leather label. A few minor repairs. The Atlas Minor was first published in 1729 and reprinted in 1732.

PUERTO RICO

San Juan, Puerto Rico, in 1766, (63) coloured, facsimile, 33 by 46 cm..

Information from Biblioteca Digital Puertorriquena:



Titulo Plaza de Sn. Juan de Puerto Rico. Rueda, Manuel de. Autor "Reproduced from the Library of Congress copy of Manuel de Rueda's Atlas Americano published in Havana in 1766." Descripción Publicador del original Havana : s.n. Fecha 1766 Formato del original 1 map : col. ; 29 x 58 cm. on sheet 53 x 70 cm. ; Scale ca. 1:5,675. Temas San Juan (P.R.) -- maps -- Early works to \$800 -- Facsimiles. Publicador Universidad de Puerto Rico, Recinto de Río Piedras. Fecha Imagen digital 2005-09-25 Tipo de recurso imagen fija Formato jpeg Tamaño imagen digital 1.40 MB Formato original: 1 mapa en la Colección Puertorriqueña del Sistema de Bibliotecas, Universidad de Puerto Rico, Recinto de Río Piedras. Fuente Relación Reproducción digital del mapa con número de clasificación: Map Raro R919p de la colección Puertorrigueña del Sistema de Bibliotecas, Universidad de Puerto Rico, R <u>**Plano de Puerto-Rico**</u>, (65) 1785, Lopez, black and white photocopy, 37 by 38 cm..

This and other maps by Don Tomas Lopez are described in A.L. Gomez and C.M. Porto, <u>Cartografia de Siglo XVIII: Tomas Lopez en La Real Academia</u> <u>de la Historia</u>, Real Academia de la Historia, Madrid, 2006.

Puerto Rico, (143) 1791, Lopez, black and white photograph, 40 by 76 cm.

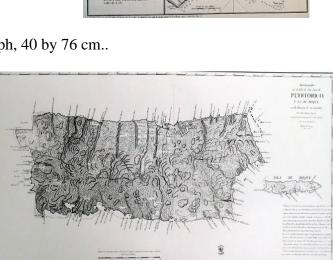
Information from the catalogue of the British Library:

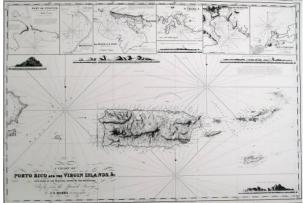
System number 004804321 *Cataloguing level* Minimal record Mapa topografio de la Isla de San Juan de Title Porto Rico y la de Bieque ... por Don Tomas Lopez. [Scale,] 10 leguas[= 128 mm] *Cartographic data* [Scale,] 10 leguas[= 128 mm]. Publisher/year 1791. *Physical descr.* 740 x 365 mm. BIEQUE, Virgin Islands (Island) -- 1791. Subject Holdings (All) Details Shelfmark Maps 143.d.12|\$n.(15.) Geographic class. *912.72972 ddc*

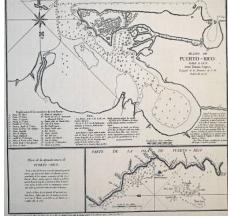
Porto Rico and the Virgin Islands, (64) 1846, Hobbs, black and white photograph, 72 by 49 cm..

Information from the catalogue of the British Library:

System number004926571Cataloguing levelMinimal recordTitleA Chart of Porto Rico and the Virgin Islands, etc.(Harbour of San Juan, Porto Rico.Scale of one nautic mile[= 45 mm.]).Cartographic dataScale of one nautic mile[= 45 mm].Publisher/year1846.Physical descr.945 x 635 mm.SubjectSAN JUAN, Puerto Rico (Town and Harbour) - -- Maps and charts -- 1846.







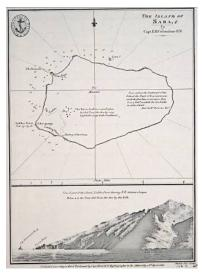
Other editions[A Chart of Porto Rico and the Virgin Islands, etc. (Harbour of San Juan,
Porto Rico. Scale of one nautic mile[= 45 mm.])] 1853 (Uk)MP17.0000127450.1
Related item Other edition available: [A Chart of Porto Rico and the Virgin Islands, etc.
(Harbour of San Juan, Porto Rico. Scale of one nautic mile[= 45 mm.])]
Holdings (All)Details
Shelfmark Maps 81110.(3.)
Geographic class.912.7295 ddc

SABA

The Island of Saba, (66) 1816, Columbine, black and white photocopy, 22 by 30 cm..

Information from the catalogue of the British Library:

004922817 System number *Cataloguing level* Minimal record *The Island of Saba, by Captain E.H. Columbine. [Admiralty Chart]* Title Publisher/year [London], 1816. SABA, Lesser Antilles (Island) -- 1816. Subject Holdings (All) Details Shelfmark Maps SEC.8.(486.) Geographic class. 912.729 ddc



Saba, (67) 18-19th century, van Beest, landscape engraving, 35 by 45 cm.

Information from the print:

<u>Saba: Op 2 Mulen Afstand in het Westen</u>. Jhr. J.E. van Heemskerck var. Beest, lith. Steendn de Industrie Utrecht D. van Lokharst. Purchased from the shop at Brimstone Hill Fortress, St. Kitts.



ST. BARTHELEMY

<u>Gustafvia Pa On Bartehelemy</u> (68) (Gustavia, St. Bartelemy), 18th century engraving, coloured, facsimile, 20 by 28 cm..

Information from the print:

Lith och t. hos Abrah.Lundquest and Co.. Purchased from the shop at Brimstone Hill Fortress, St. Kitts.



<u>Charta ofver Ön St. Barthemelmy</u>, (69) 1801, Fahlberg, coloured, facsimile, 25 by 35 cm.

Information from the Uppsala University Library:

Gustaf den IV Adolph I underdånighet tilegnad af

Författaren Samuel Fahlberg."

"Charta öfwer Ön S:t Barthelemy. Konungen af Sverige

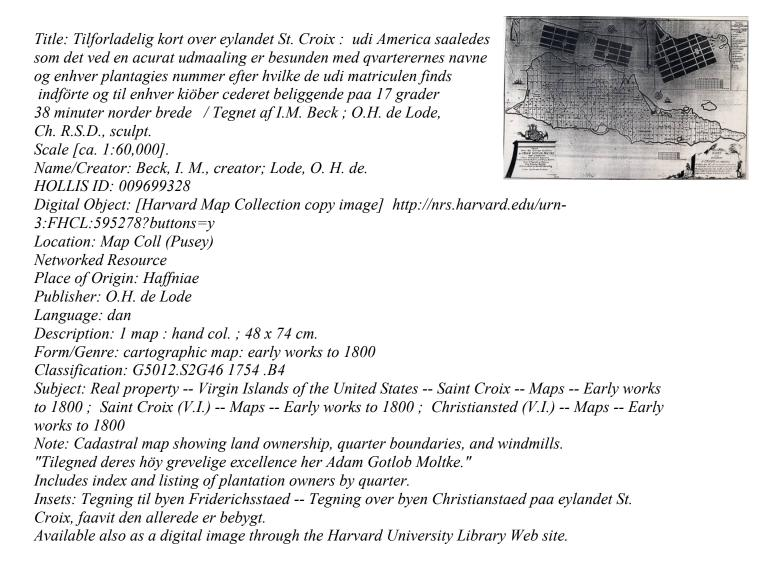


Engraved by "Fr. Akrel, Stockholm År 1801." Engraving, coloured Copper-plate 52x72 cm, sheet 54x75 cm Library of the Royal Swedish Society of Naval Sciences Charta öfver ön St. Barthelemy : Konungen af Sverige Gustaf den IV Adolph I underdånighet tilegnade af Författaren Samuel Fahlberg. Graverad af Fr. Akred 1801. Färglagd gravyr 72 x 50 cm. Handskrift / Ettbladssamlingen. (Source: Uppsala University Library)

ST. CROIX

Kort over Eylandet St. Croix udi America, (70) 1784, black and white, photocopy, 23 by 34 cm.

Information from the Harvard University Map Library catalogue (Harvard Map Collection):



<u>St. Croix</u>, (71) 1809, Faden. Two copies: black and white photograph (43 by 76 cm.); black and white photocopy (43 by 76 cm.).

Information from the catalogue of the British Library:

System number 004927057 Cataloguing level Minimal record Title A Map of the Danish and St. Croix in the West Indies. Surveyed 1799 P.L. Oxholm. London : W. Faden, 1809. *Publisher/year* Copy at Maps K.Top.123.74. Part of King George III's Topographical Collection. *Ownership* Donated to the nation by George IV. *Citation/references* British Museum, Catalogue of Maps, Prints, Drawings, etc., forming the geographical and topographical collection attached to the Library of his late Majesty King George the third, etc., London, 1829. SANTA CRUZ, West Indies -- 1809. Subject Added name OXHOLM, Peter Lotharius. George III, King of Great Britain, 1738-1820, former owner. George IV, King of Great Britain, 1762-1830, donor. Holdings (All) Details Shelfmark Maps K.Top. 123.74. Geographic class. 912.729 ddc

ST. DOMINGUE/HISPANIOLA

<u>**Hispaniola**</u>, (72) 1564, Furlani. Three copies: coloured photograph and two black and white photocopies (22 by 28 cm.).

Information from the catalogue of the British Library:

004858958 *System number Cataloguing level* Minimal record Title L'Isola Spagnola ... P. Forlano Verenese f. Publisher/year Venetia, 1564. *Ownership* Copy at Maps K.Top. 123.33. Part of King George III's Topographical Collection. Donated to the nation by George IV. Citation/references British Museum, Catalogue of Maps, Prints, Drawings, etc., forming the geographical and topographical collection attached to the Library of his late Majestv King George the third, etc., London, 1829. HISPANIOLA - -- Maps and charts -- 1564. Subject Added name FURLANI, Paoli di. George III, King of Great Britain, 1738-1820, former owner. George IV, King of Great Britain, 1762-1830, donor. Holdings (All) Details Shelfmark Maps K.Top. 123.33. Geographic class. 912.7293 ddc





Carte de L'Isle St. Domingue. (80)

French manuscript map of St. Domingue (hand-written title), c. 1700, black and white, photocopy from Tropenmuseum (Royal Tropical Institute), Amsterdam, 28 by 37 cm.. Good detail of the French portion of Hispaniola. No additional details available from the catalogue of the Tropenmuseum.



Carte de L'Isle de Saint Domingue, (73) 1722, Frezier, Amsterdam, black and white. Two copies: photocopy, 52 by 62 cm..

Information from the David Rumsey Historical Map Collection:

Collection: David Rumsey Historical Map Collection Author: Covens et Mortier; Lisle, Guillaume de, 1675-1726 Date: 1742 Short Title: Saint Domingue. Publisher: Covens & Mortier Amsterdam Type: Atlas Map *Obj Height cm:* 49 *Obj Width cm:* 61 Scale 1: 1,300,000 Note: Engraved map in outline color. Relief shown pictorially. Reference: Tooley, Mapping of America, p. 24, no. 60 (1730 ed.); P-Maps p. 774 (1741 ed.); Catalogue of maps of Hispanic America, v. 1, p. 263. World Area: West Indies Country: Dominican Republic; Haiti Full Title: Carte de l'Isle de Saint Domingue. Dressee en 1722 pour l'usage du Roy, sur les memoires de Mr. Frezier, Ingenieur de S.M. et autres assujetis aux observations astronomiques. Par G. de



l'Isle, premier Geographe du Roy, de l'Academie Rle. des Sciences. A Amsterdam, Chez Jean Covens et Corneille Mortier, Geographes. (Title in upper margin:) Insulae S. Dominicae tabula accuratissima. (1742) List No: 4638.097 Page No: (93) Series No: 124 Pub Title: Atlas nouveau, contenant toutes les parties su Monde, ou sont exactement remarquees les empires, monarchies, royaumes, etats, republiques, &c. Par Guillaume de l'Isle. Premier Geographe de sa Majeste. A Amsterdam, Chez Jean Covens & Corneille Mortier, sur le *Vygendam. (illus. on title page) Socio ditata labore ... J. Wandelaar del. et fecit. (bound with)* Inleidinge tot de Geographie ... Door den Heer Sanson d'Abbeville, Ordinaris Geographist des Konings. Te Amsterdam, By Johannes Covens en Cornelis Mortier, Boekverkopers op den Vygendam. Met Privilelgie der Heeren Staaten van Holland en West-Vriesland. Pub Reference: cf P596; cf Koeman C&M 6; Tooley, Mapping of America p. 4-11; NMM 227, 228. Institution: Rumsey Collection **Ownership Statement:** Copyright 2006

L'Isle St. Domingue ou Espagnole, (74) 1723, De Fer. Two copies: coloured photograph (32 by 40 cm.); black and white photocopy (59 by 44 cm.).

Information from the catalogue of the British Library:

004858966 *System number* Cataloguing level Minimal record *Title L'Isle de St. Domingue ou Espagnola, par N. de Fer.* Publisher/vear Paris. 1723. Copy at Maps K.Top.123.34. Part of King George III's Ownership Topographical Collection. Donated to the nation by George IV. British Museum, Catalogue of Maps, Prints, Drawings, etc., forming the Citation/references geographical and topographical collection attached to the Library of his late Majesty King George the third, etc., London, 1829. HISPANIOLA - -- Maps and charts -- 1723. Subject Added name FER, Nicolas de. George III, King of Great Britain, 1738-1820, former owner. George IV, King of Great Britain, 1762-1830, donor. Holdings (All) Details Shelfmark Maps K.Top.123.34. Geographic class. 912.7293 ddc





Nieuwe en Naaukeurige Pakaart van het Eyland Hispaniona of St. Domingo, (81) 1734, van

Keulen, black and white photocopy (95 by 55 cm.).

Information from the catalogue of Maaslands Antiquariaat:

Titel Jaar Publicatie Omschrijving	Nieuwe en nauwkeurige Paskaart van het Eyland Hispaniola of St.Domingo 1734 J.v.Keulen De gravure toont het eilandHispaniola of St.Domingo in zijn geheel met daarbij nogenkele inzetten van de kustin detail. De gravure werd gepubliceerd in de atlas Van J.v.Keulen:"Nieuwe Groote Lichtende Zeefakkel" 1734
Formaat	603-1024 mm.
Conditie	Goed
Techniek	Kopergravure
Kleur	Handgekleurd
Verso	Blank
Prijs	Op aanvraag
Code	220108

L'Isle St. Domingue, (83) 1749, Vaugondy, coloured photograph, 22 by 28 cm.

Information from the catalogue of Paulus Swaen Old Maps:

Publisher : VAUGONDY, R. de Title : L'Isle St. Domingue. Published in Paris, later than 1748. Size : 6.4 x 8.4 inches. / 16.2 x 21.3 cm. Colouring : In original o/l colours.

Description : Nice small map of Hispaniola. Including the Caicos Islands and the Great Inagua. From Atlas Portatif Universel, by Robert de Vaugondy.



An Authentic Plan of the Town and Harbour of Cap-Francois in the Isle of St. Domingo,

(75) 1760, Jefferys, black and white, photocopy, 33 by 48 cm.

Information from the catalogue of the British Library:

Title [An Authentic Plan of the Town and Harbour of Cap-François, in the Isle of St. Domingo. By Thomas Jefferys, Geographer to His Royal Highness the Prince of Wales. [Scale,] British Fathoms, 400[= 52 mm]] Publisher/year London : Published by Thomas Jefferys near Charing Cross, 1760. General note Price 2s. Copy at Maps K.Top.123.39. Part of King George III's Topographical Collection. *Ownership* Donated to the nation by George IV. British Museum, Catalogue of Maps, Prints, Drawings, etc., forming the *Citation/references* geographical and topographical collection attached to the Library of his late Majesty King George the third, etc., London, 1829. CAP-HAITIEN, Haiti (Town) -- 1760 (1760). Subject Added name George III, King of Great Britain, 1738-1820, former owner. George IV, King of Great Britain, 1762-1830, donor. *Related item* An Authentic Plan of the Town and Harbour of Cap-François, in the Isle of St. Domingo. By Thomas Jefferys, Geographer to His Royal Highness the Prince of Wales. [Scale,] British Fathoms, 400[= 52 mm] London: Printed for Thomas Jeffervs, 1760 (Uk)MP17.0000027835 Related item Related item: An Authentic Plan of the Town and Harbour of Cap-François, in the Isle of St. Domingo. By Thomas Jefferys, Geographer to His Royal Highness the Prince of Wales. [Scale,] British Fathoms, 400[= 52 mm] Holdings (All) Details Holdings note Map Collections Maps K.Top. 123.39. [Another state. With additional *imprint, outside plate, at lower right-hand corner*] Maps K.Top. 123.39. Shelfmark Geographic class. 912.7294 ddc

Plan of the City of San Domingo, (84) c. 1775, Jefferys, coloured photograph, 22 by 28 cm.

Information from the catalogue of the British Library:

System number	004927296	And And Anna Pray and Anna Anna Anna Anna Anna Anna Anna
Cataloguing level	Minimal record	and an art of the
Title Plan of the C	ity of San Domingo. T. Jefferys, sculp.	
[Scale, 1 inch = $about$	ut 500 yards]	and a second and the
Cartographic data	[Scale, 1 inch = about 500 yards].	
Publisher/year	London : T. Jefferys, 1762.	- The Party
Physical descr.	266 x 185 mm. 4°.	
Link note (In: A	Description of the Spanish Islands and	Settlement



Link note (*In: A Description of the Spanish Islands and Settlements on the coast of the West Indies, etc. pl. 30. p. 34*)

SubjectSANTO DOMINGO, Hispaniola (City) -- 1762.Holdings (All)DetailsShelfmark145.c.15.Geographic class.912.7293 ddc

Carte de L'Isle de St. Domingue, (85) 1780, Bonne, photograph, 22 by 28 cm..

Information from the catalogue of Fairwinds Antique Maps:

Carte de l'Isle de St. Domingue une des Grandes Antilles, Colonie Francoise et Espagnol

Bonne's detailed Hispaniola map, with the Spanish part extending, unusually, to Gonave Bay, dividing French Haiti in two parts.

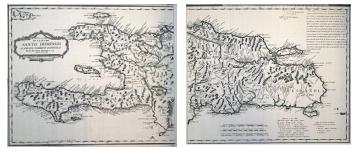
A nicely colored map from Bonne's much reprinted "Atlas de Toutes les Parties Connues du Monde."

Item Number: GG2224 Cartographer: Bonne Place & Date: Geneva / 1780 **Size:** 12 3/4" x 8 1/2"

<u>Carta Plana de la Isla de Santo Domingo</u>, (78) 1784, Lopez, black and white, photocopy, in two adjoining separate sheets, each 36 by 42 cm.

Information from the catalogue of he British Library:

System number 004858978 Minimal record *Cataloguing level Title Carta plana de la Isla de Santo Domingo,* Hamada tambien Española. Por Don J. Lopez. Publisher/year Madrid, 1784. 2 Sh. *Physical descr.* Subject HISPANIOLA - -- Maps and charts -- 1784. Holdings (All) Details Shelfmark Maps 143.d.12.*(10.) Geographic class. 912.7293 ddc





Plan de la Ville des Cayes (77) (St. Domingue), c. 1785, black and white, photograph, 26 by 32 cm..

Information from the catalogue of the National Library of France:

Type : *document cartographique*, *monographie Titre(s)* : *Plan de la ville des Cayes, dans l'isle de St. Domingue* [Document cartographique] Échelle(s) : 500 toises [=Om. 137 ; 1:9 600 environ] Publication : Paris : Charles Dien, 1786 Éditeur : Dien, Charles (17..-18..?; père) Description matérielle : 1 flle ; 450 x 365 Note(s) : 1786. N° 50 *Sujet(s)* : *Plans de ville* Sujet(s) géographique(s) : Les Cayes, Département du Sud (Haïti) *Classement géographique : Amérique > Haïti Typologie* : *Carte* Appartient au recueil : Registre C; 01621 *Notice* n° : *FRBNF40637416* Précisions sur l'exemplaire Richelieu - Cartes et plans - magasin 1 GE DD-206 (5) support : carte imprimée



Plano de la Plaza y Ciudad de Santo Domingo, (76) 1785, Lopez, photocopy, black and white, 29 by 40 cm.

Information from the catalogue of the British Library:

System number	004927299	
Cataloguing level	Minimal record	
Title Plano de la	Plaza y Ciudad de Santo Domingo,	
Capital de la Isla E	Sspaãnola. Por D ⁿ T. Lopez.	
Escala de 700 vara	$s \ castellanas[= 110 \ mm]$	
Cartographic data	Escala de 700 varas castellanas[=	= 110 mm].
Publisher/year	Madrid, 1785.	-
Physical descr.	400 x 290 mm.	1
Subject SAN	TO DOMINGO, Hispaniola (City) 1	1785.
Holdings (All)	Details	
Shelfmark Map	s 143.d.12.*(12.) Geographic class.	912.7293



ddc

Plan de la Ville des Rades et des Environs du Port-au-Prince, (86) 1785, Phelipeau, Paris,

coloured photograph, 32 by 40 cm..

Information from the catalogue of the British Library:

System number 004913252 *Cataloguing level* Minimal record Title Plan de la Ville, des Rades et des Environs du Port-au-Prince ... *Échelle de 300 toises*[= 55 mm.] *Cartographic data* Échelle de 300 toises [= 55 mm]. LinkParis : Chez le Sr. Phelipeau, 1790. Publisher/vear Physical descr. 440 x 355 mm. Subject PORT AU PRINCE, Haiti (Town and Harbour) -- 1790. Holdings (All) Details Maps * 80910.(20.) Shelfmark 912.7294 ddc Geographic class.



Additional information from the catalogue of the John Carter Brown Library, Brown University.

Collection: JCB Archive of Early American Images Accession number: 09745 *Record number:* 09745-6 JCB call number: E791 P793r / 3-SIZE Image title: Plan de la Ville des Rades et des Environs du Port-au-prince dans l'isle Saint Domingue Place image published: Paris Image publisher: Chez le Sr. Phelipeau, Ingenieur Geographe ... Image date: 1785 Image function: тар Technique: etching, engraving Image dimension height: 33.5 cm. Image dimension width: 44.9 cm. [both pages] Page dimension height:

43.2 cm. *Page dimension width:* 59 cm. [both pages]Page dimension width *Materials medium:* ink *Materials support:* paper Languages: French Description: Plan of Port-au-Prince on Saint Domingue, present-day Haiti. Cartographic elements include compass rose, soundings, scale, some topographic details, and location of roads, buildings, gardens and fortifications. Source creator: Ponce. Nicolas. 1746-1831 *Source Title:* Recueil de vues des lieux principaux de la colonie françoise de Saint-Domingue *Source place of publication:* A Paris Source publisher: Chez M. Moreau de Saint-Méry, ... M. Ponce, ... M. Phelipeau Source date: 1791 notes: Also attributed to Médéric Louis Elie Moreau de Saint-Méry. *Time Period:* 1751-1800 Subject Area: Geography, maps, city views and plans geographic area: Caribbean Islands Subject headings: Port-au-Prince (Haiti)--Maps *Provenance/Donor:* Acquired in 1868. *Owner and copyright:* ©John Carter Brown Library, Box 1894, Brown University, Providence, R.I. 02912

Isle of St. Domingo or Hispaniola, (79) 1794, Faden. Two copies: coloured photograph (26 by 42 cm.); and black and white photocopy (56 by 35 cm.).

Information from the catalogue of the British Library:

System number 004858984 Cataloguing level Minimal record



Island of St. Domingo or Hispaniola. Title *Publisher/year* London : W. Faden, 1794. Copy at Maps K.Top.123.36.2. Part of King George III's Topographical *Ownership* Collection. Donated to the nation by George IV. British Museum, Catalogue of Maps, Prints, Drawings, etc., forming the *Citation/references* geographical and topographical collection attached to the Library of his late Majesty King George the third, etc., London, 1829. *Subject* HISPANIOLA - -- Maps and charts -- 1794. Added name George III, King of Great Britain, 1738-1820, former owner. George IV, King of Great Britain, 1762-1830, donor. Holdings (All) Details Holdings note *Map Collections Maps K.Top.123.36.2.* [Another copy] Shelfmark Maps * 80910.(4.) Shelfmark Maps K.Top. 123.36.2. Geographic class. 912.7293 ddc

ST. EUSTATIUS

St. Eustatius, (87) undated (est. 1760-1790), engraving of harbour with ships, black and white, facsimile, 69 by 26 cm.. No details available. Purchased from the St. Eustatius Historical Museum, Oranjestad.



St. Eustatius, en het Handelen der Slaven aen de Hollandsche en Engelsche Schepen, (88)

undated (est. 1760-1770) naval engraving of ships in St. Eustatius harbour, coloured, facsimile, 45 by 28 cm.. No details available. Purchased from the St. Eustatius Historical Museum, Oranjestad. The picture illustrates slave-trading between the Dutch and the English.



HS-beelding van het Fransch, Eylandt St. Eustatius met den Slavehandel der Fransche en

Hollanders, (89) 1763, naval engraving of ships in St. Eustatius harbour, coloured, facsimile, 45 by 28 cm.. No details available. Purchased from the St. Eustatius Historical Museum, Oranjestad. Note: this engraving is very similar to the previous item, in this case illustrating slave trading between the Dutch and the French.



St. Eustatius: View of the Quill and Fort Oranje, with the upper and lower town, (90)

undated, engraving, coloured, facsimile, 42 by 30 cm.. No details available. Purchased from the St. Eustatius Historical Museum, Oranjestad.



<u>Plan de L'Isle de St. Eustache</u>, (91) undated, black and white, photocopy, 35 by 24 cm.. Excellent depiction of property boundaries. Estimated date: 1750-1800. No details available.



<u>Nieuwe Kaart van het Eyland St. Eustatius</u>, (92) 1775, Ottens. Four copies: photocopy, black and white (38 by 50 cm.); black and white photograph (38 by 50 cm.); and two coloured facsimiles (47 by 61 cm.).

Information from catalogue of the British Library:

004933310	
Minimal record	
Nieuwe Kaart van het Eyland St. Eustatius in	Č
Plantagien, met de Naamen der Bezitteren	
van driehonderd - en - vyftig Kettingen[= 410 mm]	-
Kettingen[= 410 mm].	
Amsterdam, 1775.	
495 x 370 mm.	
SINT EUSTATIUS, Leeward Islands (Island) 177	5.
Details	
Maps 82200.(1.)	
	Minimal record Nieuwe Kaart van het Eyland St. Eustatius in Plantagien, met de Naamen der Bezitteren van driehonderd - en - vyftig Kettingen[= 410 mm] Kettingen[= 410 mm]. Amsterdam, 1775. 495 x 370 mm. SINT EUSTATIUS, Leeward Islands (Island) 177 Details



Additional information from the catalogue of Kauai Fine Prints.

R.OTTENS, Nieuwe Kaart van het Eyland St.Eustatius. An interesting item with names and locations of 76 plantations. At the time of this map St.Eustatius was described as the "golden rock" a wealthy centre for smuggling. 1775 15"x20"

The Island of St. Eustatius corruptly St. Eustatia, (93) 1795, Faden. Two copies: black and white photograph (59 by 50 cm.); black and white photocopy (39 by 26 cm).

Information from the catalogue of the British Library:

System number 004933311 *Cataloguing level* Minimal record The Island of St. Eustatius corruptly St. Eustatia ... by W. Faden. Title [Scale,] one English mile[= 112 mm.]. Engraved by T. Foot. *Cartographic data* [Scale,] one English mile[= 112 mm]. Publisher/year London : W. Faden, 1795. Physical descr. 550 x 475 mm. *Ownership* Copy at Maps K.Top.123.75. Part of King George III's Topographical Collection. Donated to the nation by George IV. British Museum, Catalogue of Maps, Prints, Drawings, etc., forming the *Citation/references* geographical and topographical collection attached to the Library of his late Majesty King George the third, etc., London, 1829. SINT EUSTATIUS, Leeward Islands (Island) -- 1795. Subject Added name LinkFaden, William.

FOOT, Thomas.

George III, King of Great Britain, 1738-1820, former owner. George IV, King of Great Britain, 1762-1830, donor. Holdings (All) Details Shelfmark Maps K.Top.123.75. Geographic class. 912.7297 ddc

ST. JOHN

<u>Charte over den Danske Oe St. Jan</u>, (94) 1780, Oxholm. Two copies: black and white photograph (76 by 47 cm.); and black and white photocopy (76 by 47 cm.).

Information from the catalogue of the British Library:

004924023 *System number Cataloguing level* Minimal record Title Charte over den Danske Øe St Jan i America optaget i Aaret 1780, og udgivet i Aaret 1800 af P.L. Oxholm. Scale af en Dansk Miil. [= 305 mm] Cartographic data Scale af en Dansk Miil. [= 305 mm].Publisher/year Kiöbenhavn, 1800. 1000 x 650 mm. *Physical descr.* SAINT JOHN ISLAND, Virgin Islands -- 1800. Subject Added name OXHOLM, Peter Lotharius. Holdings (All) Details Holdings note *Map Collections Maps* * 81470.(1.) [Another copy] Shelfmark Maps 23.e.1.(9.) Maps * 81470.(1.) Shelfmark Geographic class. *912.72972 ddc*



ST. KITTS (ST. CHRISTOPHER AND NEVIS)

<u>Carte de Lisle de Sainct Christophle</u>, (95) 1667, Mariette, coloured, facsimile, 2 copies, 31 by 43 cm.

Information from the catalogue of the British Library:

System number 004924137 Cataloguing level Minimal record Title Carte de l'Isle de Sainct Christophle ... A. Peyrounin sculp. *Échelle de deux lieues* [= 85 mm]Échelle de deux lieues [= 85 mm]. Cartographic data Publisher/vear Paris : P. Mariette, 1667. Physical descr. Pl. 35. 430 x 320 mm. fol. Copy at Maps K.Top.123.77. Part of King George III's Topographical Collection. *Ownership* Donated to the nation by George IV. Link note (In: Cartes Générales de tovtes les parties dv Monde ... par les Sieurs Sanson, etc) *Citation/references* British Museum, Catalogue of Maps, Prints, Drawings, etc., forming the geographical and topographical collection attached to the Library of his late Majesty King George the third, etc., London, 1829. Subject SAINT KITTS, Leeward Islands (Island) -- 1667. Added name George III, King of Great Britain, 1738-1820, former owner. George IV, King of Great Britain, 1762-1830, donor. Holdings (All) Details *Map Collections Maps* 82170.(1.) [Another copy of the Map] Holdings note *Map Collections Maps K.Top.123.77. [Another copy] Maps C.39.e.2*. Shelfmark Shelfmark Maps 82170.(1.) Maps K.Top.123.77. Shelfmark 912.7297 ddc Geographic class.

The Island of St. Christophers alias St. Kitts, (96) c. 1700, Moll, black and white, photocopy, 25 by 33 cm..

Information from the catalogue of the British Library:

System number004924141Cataloguing levelMinimal recordTitleThe Island of St. Christophers alias Saint Kitts. By H. Moll ...[Scale,] English miles, 5[= 55 mm]Cartographic data[Scale,] English miles, 5[= 55 mm].Publisher/year[London], [1710]Physical descr.275 x 200 mm.OwnershipCopy at Maps K.Top.123.78. Part of King George III's



Ownership Copy at Maps K.Top.123.78. Part of King George III's Topographical Collection. Donated to the nation by George IV.

65

Citation/references British Museum, Catalogue of Maps, Prints, Drawings, etc., forming the geographical and topographical collection attached to the Library of his late Majesty King George the third, etc., London, 1829. Subject SAINT KITTS, Leeward Islands (Island) -- 1710. Added name LinkMOLL, Herman. George III, King of Great Britain, 1738-1820, former owner. George IV, King of Great Britain, 1762-1830, donor. Holdings (All) Details Shelfmark Maps K.Top.123.78. Geographic class. 912.7297 ddc

<u>Carte de L'Isle St. Christophe</u>, (97) 1758(?), Belin, coloured photograph, 22 by 28 cm.

Information from Mapforum.com:



CARTE DE L'ISLE / S.T CHRISTOPHE / Pour servir à l'Intelligence / de cette Histoire, / Copiée / avec permission de M.gr le Maréchal / DE CASTRIES, / Ministre et Secretaire d'État de la / Marine et des Colonies. / Sur la Carte de Belin, inserée dans / sa description Geographique / DES ISLES ANTILLES. [5a]

<u>St. Christopher, or St. Kitts</u> (98) (includes separate map of Nevis), 1775, Ravell/Jefferys, black and white, photocopy, 48 by 61 cm. (2 copies).

Information from the catalogue of the British Library:

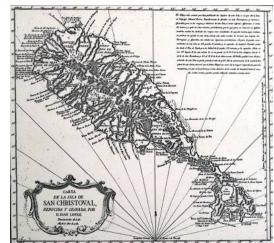
004924154 *System number Cataloguing level* Minimal record Title St. Christophers, or Saint Kitts. Surveyed by A. Ravell ... *Engraved by T. Jefferys.* [Scale,] 3 *English miles*[= 90 mm] [Scale,] 3 English miles[= 90 mm]. Cartographic data Publisher/vear London : Laurie & Whittle, 1794. *Physical descr.* 625 x 470 mm. Subject SAINT KITTS, Leeward Islands (Island) -- 1794. Added name JEFFERYS, Thomas. RAVELL, Anthony. Holdings (All) Details Maps 23.e.1.(6.) Shelfmark Geographic class. 912.7297 ddc



<u>Carta de la Isla de San Christoval</u>, (99) 1780, Lopez, photocopy, black and white, 39 by 42 cm. (two copies).

Information from the catalogue of the British Library:

004924149 *System number* Cataloguing level Minimal record Title Carta de la Isla de San Christoval, reducida y gravada, por D.J. Lopez. [Scale,] Leguas marinas, 6[= 310 mm][Scale,] Leguas marinas, 6[= 310 mm]. *Cartographic data* Publisher/year Madrid, 1780. *Physical descr.* 400 x 365 mm. Subject SAINT KITTS, Leeward Islands (Island) -- 1780. Holdings (All) Details Shelfmark Maps 143.d.12.(27.) 912.7297 ddc Geographic class.



An Accurate Map of the Islands of St. Christophers and Nevis, (100) Fielding, 1782, coloured,

facsimile, 45 by 54 cm. (two copies).

Information from Pennymead.com:



1782 An Accurate map of the islands of St Christophers and Nevis in the West Indies. By an Officer. With the position of the English and French Fleets. February 7th 1782. I. Fielding, London 1782 Engraved map of the islands with good detail of roads and villages

<u>View of Brimstone Hill Fortress, St. Kitts (untitled)</u>, (101) 18th century (?), engraving, coloured, facsimile, 33 by 54 cm.. No information available. Purchased from the Brimstone Hill Fortress shop, St. Kitts.



<u>Charles Town, Nevis</u>, (102) 18th century (?), engraving, coloured, facsimile, 10 by 32 cm.. W.S. Andrews, H.C. Trery Lith., W. Spreat (Exeter). No additional information available. Purchased at the Brimstone Fortress shop, St. Kitts.



<u>View of the Town and Harbour of Basse Terre in the Island of St. Christopher</u>, (103) 1808, engraving, coloured, facsimile, 16 by 56 cm.



The image comes from the following publication:

Coke, T. 1808. A History of the West Indies, containing the Natural, Civil, and Ecclesiastical History of each Island: with an account of the Missions instituted in those islands, from the commencement of their civilization; but more especially of the Missions which have been established in that archipelago by the Society late in connexion with the Rev. John Wesley. 3 vols.. Printed by Nuttall, Fisher, and Dixon, Liverpool. The image is in Vol. II, opposite p. 36.

View of the Methodist Chapel in Charlestown in the Island of Nevis, (104) 1811, engraving,

coloured, facsimile, 18 by 25 cm.. Purchased at the Brimstone Fortress shop, St. Kitts.

Information from the Virginia Foundation for the Humanities and the University of Virginia Library:

Source: Thomas Coke, A History of the West Indies (London, 1811), vol. 3, after title page. (Copy in the John Carter Brown Library at Brown University)



Comments Caption, "A view of the Methodist chapel in Charlestown in the island of Nevis". The Methodist congregation in Nevis was established in the late 1780s or early 1790s; by 1802 it numbered 900 "coloured people and blacks" (Coke, p. 27). The original structure of the chapel shown on the right was built around 1797. In the foreground are free women of color and slaves, apparently dressed for Sunday services. In the British Library copy, this illustration is found in vol. 2 (London, 1810).

St. Christophers, (105) 1823, Lucas, coloured, facsimile, 22 by 30 cm.

Information from the David Rumsey Collection:

Full Title: St. Christophers. B.T. Welch & Co. Sc. Drawn & Published by F. Lucas Jr. Baltimore.

Author: Lucas, Fielding Jr.

Date: 1823

This historical cartographic image is part of the David Rumsey Historical Map Collection, www.davidrumsey.com, a large collection of online antique, rare, old, and historical maps, atlases, globes, charts, and other cartographic items. Read more about the Collection. Or you can view the entire David Rumsey Map Collection in Insight.

Full David Rumsey Map Collection Catalog Record:

Author: Lucas, Fielding Jr. Date: 1823 Short Title: St. Christophers. Publisher: Baltimore: Fielding Lucas Jr. Type: Atlas Map Object Height cm: 23 Object Width cm: 31 Scale 1: 40,392

Note: Full color.

Reference: P742-86.

Country: St. Christophers

List No: 4584.082

Series No: 86

Engraver or Printer: B.T. Welch & Co.

Published In: A General Atlas Containing Distinct Maps Of all the Known Countries in the World, Constructed from the Latest Authority. Written and Engraved by Jos. Perkins, Philadelphia. Baltimore: Published by Fielding Lucas, Jun. No. 138, Market Street. Baltimore. Entered ... by F. Lucas Jr. of the State of Maryland June 3, 1823.

Publication Author: Lucas, Fielding Jr.

Publication Date: 1823

Publication Reference: P742.

Publication Note: The first edition, first state (see our first edition, second state for comparison)



of Lucas' best general atlas and the finest general atlas produced in the U.S. at that time (In asserting this we omit the Tanner and Finley American Atlases of 1823 and 1826 respectively because they were not general atlases - cartographically they may have been superior to the Lucas, but not as broad in coverage). The quality of the engraving (most of the U.S. maps were engraved by B.T. Welch, others by Young & Delker, J.V.N. Throop, Cone & Freeman, and Kneass) is superb, the detail is very fine, and the coloring is delicate and elegant. While the same Lucas drawn base maps were used in this atlas and the 1822 American Atlas by Carey and Lea (and thereby created strained relations between him and Carey and Lea), the maps in this Lucas Atlas are far superior in quality - Welch reengraved many of the maps for Lucas that Young & Delker had engraved for Carey and Lea. It is interesting to note that the Carey and Lea maps are usually earlier states of the Lucas maps. The Atlantic Islands and the West Indies Island Maps are mostly copied from Thomson's General Atlas of 1817 (see our copy) as is the Mountains and Rivers plate (reduced). Many maps are derived from the earlier Lucas Atlas of 1815-17 which copied the Oddy Atlas maps for the non U.S. state maps. Some copies have solid color. Maps of Mexico, Canada, and N. America (updated by Lucas in the arctic), are copied from Arrowsmith's General Atlas of 1823 (first ed. was 1817). The classical maps derive from Melish's Atlas of Ancient Geography of 1815. Half leather with marbled paper covered boards, thick outline color, title on spine - "Lucas's Cabinet Atlas."

Publication List No: 4584.000 Publication Type: World Atlas Publication Maps: 100 Publication Height cm: 39 Publication Width cm: 32

A New Topographic Map of the Island of St. Christopher West Indies, (106) 1828, Mahon, coloured photograph, 32 by 43 cm. In addition, separate photographs of the western third, the middle third, and the eastern third (each 32 by 43 cm.).

Information from the catalogue of the British Library:

005006305 *System number* Author - personal McMahon, William. *Title* A new topographical map of the island of Saint Christopher in the West Indies describing all the plantations with their respective boundaries, the parishes, churches, towns, rivers, gutts, high ways, &c. &c. by William McMahon, surveyor of the island. Scale [ca. 1:11 880]. Yards, 3300 [=255mm]. *Cartographic data* Publisher/vear [London] : Edward Stanford, 26 & 27 Cockspur Street Charing Cross S.W., 1828. *Physical descr. 1 map : hand col ; 133x178cm.* General note Includes tables of land holdings. Includes list of subscribers. Four sheets joined and mounted on roller. Inset: The south east part of the island [1:11 880]. Contents



SubjectSaint Kitts, Leeward Islands : island - -- Maps and charts -- 1828.Holdings (All)DetailsShelfmarkMaps S.T.S.Geographic class.912.72973 ddc

ST. LUCIA

Carte de L'Isle de Sainte Lucie, (107) 1758, Bellin, photograph, 22 by 28 cm.

Information from the catalogue of the Old Print Shop:

Carte de L'Isle de Sainte Lucie. Artist: Jacques Bellin Publisher: Published by Jean Francois de La Harpe, Paris. Medium: Copper plate engraving, Date: 1758, 1780.



St. Lucia, (108) 1775, Jefferys, coloured photograph, 33 by 48 cm.

Information from the David Rumsey Collection:

Collection: David Rumsey Historical Map Author: Jefferys, Thomas Date: 1775 Short Title: St. Lucia. Publisher: Sayer and Bennett, London Type: Atlas Map Obj Height cm: 61 *Obj Width cm:* 47 Scale 1: 120.000 Note:

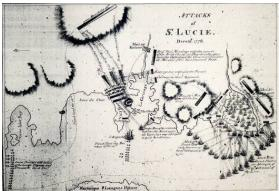


Engraved map showing forested areas, plantations, anchorages, forts, Carib villages, etc. Relief shown by hachures; depths by soundings. Includes (ca. 1:14,000) scale "Plan of the Carenage." Reference:

cf LC Maps and charts of North America and the West Indies 1750-1789, 2070 (1775 and later eds.); NMM 360 (1775 edition), 366 (1796 edition); P2701 (1787 edition), P2702 (1794 edition) Country: Saint Lucia Full Title: St. Lucia; done from surveys and observations made by the English whilst in their possession, by Thomas Jefferys, Geographer to the King. London, printed for Robt. Sayer, Map & Printseller, no. 53 in Fleet Street, as the Act directs 20th Feby 1775. List No: 4723.033 Page No: IX Series No: 52 **Publication** Author: Jeffervs, Thomas *Pub Date:* 1788 Pub Title: The West-India atlas: or, a compendious description of the West-Indies: illustrated with forty one correct charts and maps, taken From actual surveys. Together with an historical account of the several countries and islands which compose that part of the world. Pub Reference: cf NMM 360 (1775 edition), 366 (1796 edition); P2701 (1787 edition). *Pub Note:* This is a superb atlas of the West Indies and a companion atlas to Jeffery's American Atlas also first issued in 1775. The latest date on the charts in this copy is 1788 (The Cape Verd Islands). There is a beautifully illustrated title page that precedes the main title page, which reads "The West Indian Atlas..." Jefferys died in 1771; Sayer and Bennet acquired his materials in preparation for this atlas, and published the atlas posthumously under his name (as they did with the American Atlas) in 1775. The heart of this atlas and the most detailed part is the sixteen sheet large chart and index sheet of the whole of the West Indies. The rest of the atlas consists of charts of the Atlantic Islands and the British Channel, as well as individual maps and charts of seventeen islands in the West Indies. Twenty seven pages of text gives the sources for the maps and charts, and a historical account of the West Indies. Three of the large chart maps also appeared in the American Atlas. Comparing the two Florida sheets in this atlas to the same sheets in the 1775 American Atlas, numerous changes to the coast lines and other features appear. That would indicate that Saver updated the charts as the atlas was reissued - Phillips shows issues of 1775, 1781, 1787, 1794, 1796, 1807, and 1818. With the 1794 and later editions, 20 maps are added of various additional islands. Saver and Bennet also published in 1775 a smaller version of this atlas called "The West India Islands: From Actual Survey and *Observations..."* that consisted of the same text, a general chart of the Islands, and the same sixteen or seventeen (depending on the edition) charts of the islands that appear in the larger version (P3942). Finally, Jefferys himself published in 1762 "A Description of the Spanish Islands and Settlements on the Coast of the West Indies" which was issued in quarto, with a general chart and 32 maps and plans of harbors and towns (P3941).

Pub List No: 4723.000 Pub Type: Regional Atlas Pub Maps: 40 Image No: 4723033 Institution: Rumsey Collection Ownership Statement: Copyright 2000

Attacks of St. Lucie, December, 1778, (109) black and white photocopy of manuscript map, 28 by 37 cm.. Manuscript, hand-drawn map in the General State Archives, The Hague, Netherlands (VEL 1435).



Information regarding the famous attack from the Global Gazetteer of the American Revolution (gaz.jrshelby.com):

"December 1778 12 ships and 6000 men attacked the French island of St. Lucia. In 2 weeks they defeated the French garrison of 13,000 men. Dividing his force, Major-General Grant selected the flank companies of 8 regiments (including from the 28th) to form a Grenadier and a Light Battalion (1,300 men) and placed them at La Vigie. It was against these men that the 12,000 French launched an attack.

"During the battle, solid masses of French were advancing on the slender British lines, our ammunition got down to the last few rounds. Colonel Meadow gave the order "Cease fire," intending to give one final volley and then finish the battle with the bayonet. At the order, in the full heat of battle, with the enemy in vastly superior numbers advancing on them, every single soldier lowered his musket and stood, waiting for death. It was a manifestation of discipline which even amazed some of the officers present."

With that final volley the French advanced stalled and they fell back. 1,300 men had defeated 12,000. Within 2 weeks the French had abandoned the island."

ST. MARTIN

Carte de L'Isle St. Martin, (110) 1774, black and white photocopy, 24 by 34 cm.



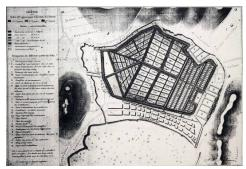
This copy was obtained from the Map Library of the University of Amsterdam, but the item can not be found in the University's on-line catalogue.

<u>Plan Des Salins de Saint Martin</u> (Grande Case saline), (111) date unknown, photocopy, black and white, 28 by 36 cm. (2 copies).



Copy obtained from the General State Archives, The Hague, Netherlands (VEL 1423)

<u>Plan Projete du Salin de Philisbourg a St. Martin</u> (Phillipsburg saline), (112) date unknown, black and white, 25 by 36 cm.



Copy obtained from the General State Archives, The Hague, Netherlands (VEL 1423).

Plan Geometral et Topographique de la ville oc. Philipsburgh (St. Maarten), (113) 1803,

photocopy in two separate sheets (slightly different in scale!), each map 29 by 35 cm.,.



Copy obtained from the General State Archives, The Hague, Netherlands (VEL 1418).

The Retreat, St. Martin, (114) 1816, S. Fahlberg, landscape engraving (coloured), facsimile, 45 by 30 cm.. Original located in the General State Archives, The Hague, Netherlands.



Purchased in St. Maarten.

ST. THOMAS

Eyland St. Thomas, (115) 1710, black and white, 46 by 76 cm.. Three copies: one photograph and two photocopies.

Information from the catalogue of the British Library:

System number004925131Cataloguing levelMinimal recordTitleNieuwe en aldereerste Afteekening, van 't Eyland SaintThomas met alle desselfs Havenen, Anker-plaatse, etc.



(De Haven van Saint Thomas De Ooster Haven van 't Eyland St. Jan.)By G. van Keulen.Publisher/yearAmsterdam, 1719.Physical descr.980 x 590 mm.SubjectSAINT THOMAS, Virgin Islands (Island) -- 1719.Holdings (All)DetailsShelfmarkMaps * 81500.(1.)Geographic class.912.72972 ddc

<u>Parti af St. Thomas</u> (116) (Charlotte Amalie, St. Thomas), 18th century (?) engraving, coloured, facsimile, 20 by 27 cm.. Originally published in Denmark.



Purchased at the shop of the Brimstone Hill Fortress, St. Kitts.

<u>**Town and Harbour of St. Thomas**</u>, (117) West Indies, 18-19th century (?) engraving, coloured, facsimile, 16 by 52 cm. (plus frame/matt).



Purchased at the shop of Brimstone Hill Fortress, St. Kitts.

ST. VINCENT AND THE GRENADINES

Plan of the Island of St. Vincent, (118) 1776, Byres, black and white, photocopy, 90 by 60 cm..

Information from the catalogue of the British Library:

System number 004925215 Cataloguing level Minimal record *Title Plan of the Island of Saint Vincent laid down by actual survey* under the direction of the Commissioners for the Sale of Lands in the ceded Islands. By J. Byres. J. Bayly sculp. Scale of British statute miles, 2[= 100 mm]*Cartographic data* Scale of British statute miles, 2[= 100 mm]. Publisher/vear London : S. Hooper, 1776. Physical descr. 612 x 930 mm. Coloured. Ownership Copy at Maps K.Top. 123.107.2. Part of King George III's Topographical Collection. Donated to the nation by George IV. Citation/references British Museum, Catalogue of Maps, Prints, Drawings, etc., forming the geographical and topographical collection attached to the Library of his late Majesty King George the third, etc., London, 1829. Subject SAINT VINCENT, West Indies -- 1776. Added name BAYLY, John. Byres, John. George III, King of Great Britain, 1738-1820, former owner. George IV, King of Great Britain, 1762-1830, donor. Other editions [Plan of the Island of Saint Vincent laid down by actual survey under the direction of the Commissioners for the Sale of Lands in the ceded Islands. By J. Byres. J. Bayly sculp. Scale of British statute miles, 2[= 100 mm]] London: Robert Wilkinson, 1794 (Uk)MP17.0000126246.1 Related item Other edition available: [Plan of the Island of Saint Vincent laid down by actual survey under the direction of the Commissioners for the Sale of Lands in the ceded Islands. By J. *Byres. J. Bayly sculp. Scale of British statute miles, 2[= 100 mm]]* Holdings (All) Details Holdings note Map Collections Maps K.Top.123.107.2. [Another copy.] Uncoloured Shelfmark Maps 82480.(2 Shelfmark Maps K.Top. 123.107.2 Geographic class. 912.729 ddc

TOBAGO

Tobago, (119) 1765, Jefferys, black and white photocopy. Three copies: 42 by 57 cm., 49 by 63 cm., and 66 by 48 cm..

Information from the catalogue of the British Library:

004944734 *System number Cataloguing level* Minimal record *Title A Map of the Island of Tobago, by T. Jefferys.* Publisher/year [London], 1765.





Copy at Maps K.Top. 123.119. Part of King George III's Topographical Collection. *Ownership* Donated to the nation by George IV.

Citation/references British Museum, Catalogue of Maps, Prints, Drawings, etc., forming the geographical and topographical collection attached to the Library of his late Majesty King George the third, etc., London, 1829.

TOBAGO (Island) - -- Maps and charts -- 1765. Subject Added name George III, King of Great Britain, 1738-1820, former owner. George IV, King of Great Britain, 1762-1830, donor.

Holdings (All) Details Shelfmark Maps K.Top.123.119. 912.72983 ddc Geographic class.

Plan of the Island of Tobago, (120) 1776, Byres, black and white, photocopy, 91 by 58 cm.

Information from the catalogue of the British Library:

004944737 *System number Cataloguing level* Minimal record *Title Plan of the Island of Tobago, laid down by actual survey* under the direction of the Honorable the Commissioners for the Sale of Lands in the Ceded Islands, by John Byres, Chief Surveyor. 1776. I. Bayly sculp. London. (To William Hewitt Esquire, His Majesty's Sole Commissioner ... and to the Proprietors in general ... this Plan is ... inscribed ... by ... John Byres.) Scale of British Statute Miles 69 1/2 nearly to a Degree. Cartographic data Scale of British Statute Miles 69 1/2 nearly to a Degree. *Publisher/year* London : S. Hooper, Novr 1st 1776. *Physical descr.* 913 x 605 mm. *Ownership* Copy at Maps K.Top.123.120. Part of King George III's Topographical Collection. Donated to the nation by George IV. British Museum, Catalogue of Maps, Prints, Drawings, etc., forming the *Citation/references* geographical and topographical collection attached to the Library of his late Majesty King George the third, etc., London, 1829. TOBAGO (Island) - -- Maps and charts -- 1776. Subject Added name BAYLY, John. Bvres, John. George III, King of Great Britain, 1738-1820, former owner. George IV, King of Great Britain, 1762-1830, donor. *Other editions* [Plan of the Island of Tobago, laid down by actual survey under the direction of the Honorable the Commissioners for the Sale of Lands in the Ceded Islands, by John Byres, Chief Surveyor. 1776. I. Bayly sculp. London. (To William Hewitt Esquire, His Majesty's Sole Commissioner ... and to the Proprietors in general ... this Plan is ... inscribed ... by ... John Byres.) Scale of British Statute Miles 69 1/2 nearly to a Degree] London: Republished by Robert Wilkinson, 14 July, 1794 (Uk)MP17.0000143582.1 Related item Other edition available: [Plan of the Island of Tobago, laid down by actual survey under the direction of the Honorable the Commissioners for the Sale of Lands in the Ceded



Islands, by John Byres, Chief Surveyor. 1776. I. Bayly sculp. London. (To William Hewitt Esquire, His Majesty's Sole Commission Holdings (All) Details Holdings note Map Collections Maps 82510.(3.) [Another copy of the Plan.] Coloured. MS. Notes Shelfmark Maps K.Top.123.120. Shelfmark Maps 82510.(3.) = Geographic class. 912.72983 ddc

A Map of the Island of Tobago, (121) 1779, Bowen, coloured photograph, 22 by 28 cm..

Information from Old World Auctions:

Tobago (A Map of the Island of Tobago, Drawn from an Actual Survey), Thomas Bowen, <u>Gentleman's Mag.</u>, London, 1779. 9.6 x 7.5". (BW) Fully engraved with much detail on the island, which takes up the entire map. Compass rose, two distance scales. Thick, hand-laid paper. The island is partitioned into seven divisions, each with the number of acres and estates. Soundings in harbors. Light offsetting. Ref: Jolley GENT-262. (B)



R'TOL

TORTOLA

Tortola, (122) Wilkinson, 1798, black and white. Four copies: one photocopy, 50 by 40 cm., two photocopies, 51 by 62 cm.; one photograph 51 by 62 cm.

Information from catalogue of the British Library:

System number Cataloguing level Title Publisher/year	004945537 Minimal record A Plan of the Island of Tortola from actual Survey, by G. King. Wilkinson, 1798.	
Citation/references	British Museum, Catalogue of Maps, Prints, Drawings, etc., forming the geographical and topographical collection attached to the Library of his	
	late Majesty King George the third, etc., London, 182	
Ownership	Copy at Maps K.Top.123.72. Part of King George III	's Topographical
	Collection. Donated to the nation by George IV.	
Subject	TORTOLA ISLAND, Virgin Islands 1798.	
Added name	KING, George.George III, King of Great Britain, 173	0
	owner. George IV, King of Great Britain, 1762-1830,	donor.
Holdings (All)	Details	
Shelfmark	Maps K.Top.123.72.	

TURKS AND CAICOS

Turks Islands, (123) 1775, printed for R. Sayer, black and white, photocopy, 30 by 47 cm.

Information from the catalogue of the British Library:

System number 004947943 *Cataloguing level* Minimal record Title Turk's Islands, from a survey made in 1753 by the Sloops l'Aigle and l'Émeraude ... with improvements from observations made in 1770 in the Sr. Edward Hawke, Kings Schooner. *One league or three miles*[= 55 mm] *Cartographic data* One league or three miles [= 55 mm]. Publisher/year London : Laurie & Whittle, 1794. *Physical descr.* 315 x 465 mm. TURKS ISLANDS, Bahamas -- 1794. Subject Other editions [Turk's Islands, from a survey made in 1753 by the Sloops l'Aigle and l'Émeraude ... with improvements from observations made in 1770 in the Sr. Edward Hawke, Kings Schooner. One league or three miles [= 55 mm]] London: R. Laurie and J. Whittle, 1810 (Uk)MP17.0000146423.1 Related item Other edition available: [Turk's Islands, from a survey made in 1753 by the Sloops l'Aigle and l'Émeraude ... with improvements from observations made in 1770 in the Sr. Edward Hawke, Kings Schooner. One league or three miles [= 55 mm]] Holdings (All) Details Holdings note Map Collections Maps * 80490.(2.) [Another copy.] Cropped Shelfmark Maps * 80490.(1.) Maps * 80490.(2.) Shelfmark Geographic class. 912.7296 ddc

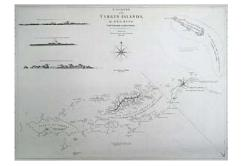
VIRGIN ISLANDS

A Survey of the Virgin Islands, (124) 1802, King, black and white, photocopy, 72 by 53 cm.

Information from the catalogue of the British Library:

004952636 *System number Cataloguing level* Minimal record Title A survey of the Virgin Islands, by G. King. London : D. Steel, 1802. Publisher/vear *Ownership* Copy at Maps K.Top.123.69. Part of King George III's Topographical Collection. Donated to the nation by George IV. *Citation/references* British Museum, Catalogue of Maps, Prints, Drawings, etc., forming the geographical and topographical collection attached to the Library of his late Majesty King

George the third, etc., London, 1829.



SubjectVIRGIN ISLANDS, West Indies - -- Maps and charts -- 1802.Added nameKING, George.George III, King of Great Britain, 1738-1820, former owner.George IV, King of Great Britain, 1762-1830, donor.Holdings (All)DetailsHoldings noteMap Collections Maps 23.e.11. [Another copy coloured]ShelfmarkMaps K.Top.123.69. ShelfmarkGeographic class.912.729 ddc

WEST INDIES/CARIBBEAN REGION

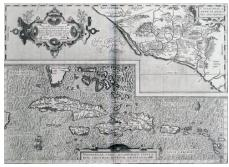
Hispaniolae, Cubae, Aliarumque Insularum Circumiacientium, Delineatio, (125) 1598, Ortelius, black and white photocopy, 36 by 50 cm.

Information from the catalogue of Paulus Swaen Old Maps:

Publisher : ORTELIUS, A. Title : Culiacanae, Americae Regionis Discriptio / Hispaniolae, Cubae, Aliarumque Insularum Circumiacientium, Delineatio Published in Antwerp, 1579.

Size : 13.8 x 19.7 inches. / 35.0 x 50.0 cm. Colouring : Coloured.

Description : Two great early maps of important regions in the New World. The first covers the region of western Mexico around Culiacan and the Spanish settlement of Villa S. Michael's, the region noted for its silver mines. The second is the first detailed map of the Greater Antilles with detail in southern Florida and the Caribbean that is quite remarkable for the period. The map includes an interesting error in that the Tropic of Capricorn is shown where the Tropic of Cancer should be. Ortelius based the maps on a variety of sources including Mercator's world map (1569) and other maps by Gutters and Alone De Santa Cruz. Three strapwork cartouches and sailing ships decorate the map. German text on verso.



Maiores Minoresque Insulae: Hispaniola, Cuba, Lucaiae et Caribes, (126) late 16th century,

d'Anville, black and white photocopy, 33 by 48 cm..

Information from the catalogue of the National Library of France:

Type : document cartographique, monographie Titre(s) : Maiores minoresque insulae. Hispaniola, Cuba, Lucaiae et Caribes [Document cartographique] Publication : [S.l.] : [s.n.], [16..] Description matérielle : 1 carte ; 35 x 47,5 cm Sujet(s) géographique(s) : Antilles, Colonie des (1492-18..?) Classement géographique : Amérique Typologie : Carte



Appartient au recueil : Collection d'Anville ; 08947

Notice n° : *FRBNF40612997*

Atlas Map of Five Caribbean Islands, (127) 1610, Hondius. Two copies: coloured photograph,

33 by 48 cm.; and black and white photocopy, 33 by 48 cm.

Information from the catalogue of the British Library:

System number 004825694 Cataloguing level Minimal record Title Cuba Insula; Hispaniola Insula; Insula Jamaica, etc. Publisher/vear 1606. *Physical descr.* fol. In: ([In:] "G. Mercatoris Atlas ... auctus ac Link note illustratus à J. Hondio." fol. 349) CUBA - -- Maps and charts -- 1606. Subject Details Holdings (All) Shelfmark *Maps* C.3.c.5. Geographic class. 912.7291 ddc



Insulae Americanae in Oceano Septentrionali, (128) Blaue, 1643-50. 2 copies: coloured photograph; one coloured faximily; 33 by 48 cm.

Information from the catalogue of Sanderus Antiquariaat:

Insulae Americanae in Oceano Septentrionali, cum Terris Adiacentibus - W. Blaeu ,1643-50. Copper engraving Size: 38 x 52.5cm (14.8 x 20.5 inches) Verso text: French



Condition: Old coloured. References: <u>Van der Krogt 2</u>, 9600:2B; <u>Burden</u>, 242. From: Le Théatre du Monde, 1643-50. Cartographically the map draws on the extremely rare chart by Hessel Gerritz, c.1631. The area of coverage is exactly the same with the exception of Blaeu's addition of the west coast of Central America. (<u>Burden</u>)

Les Isles Antilles etc. Entre lesquelles font Les Lucayes, et Les Caribes, (129) 1656, Sanson,

black and white photocopy, 40 by 55 cm..

Information from the catalogue of the British Library:

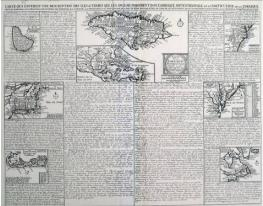
Full Record Format options: Record 2 out of 5 System number Cataloguing level	Standard format Summary MARC tags Previous Record Next Record 004955553 Minimal record	
Title	Les Isles Antilles, entre lesquelles sont les Lucayes et les Caribes, par N.	
	Sanson.	
Publisher/year	1656.	
Citation/references	British Museum, Catalogue of Maps, Prints, Drawings, etc., forming the geographical and topographical collection attached to the Library of his late Majesty King George the third, etc., London, 1829.	
Ownership	Copy at Maps K.Top.123.4. Part of King George III's Topographical	
	Collection. Donated to the nation by George IV.	
Subject	WEST INDIES Maps and charts 1656.	
Added name	SANSON, Nicolas, the elder.	
	George III, King of Great Britain, 1738-1820, former owner.	
	George IV, King of Great Britain, 1762-1830, donor.	
Holdings (All)	Details	
Shelfmark	Maps K.Top.123.4	

<u>Carte Qui Contient Une Description Des Iles et Terres Que Les Anglois Possedent Dans</u> <u>L'Amerique Septentrionale, etc</u>., (130) c. 1670, Chatelain, black and white photocopy, 41 by 50 cm..

Information from the catalogue of Sanderus Antiquariaat:

Antique map of West Indies by Châtelain

Carte qui Contient une Description des Iles & Terres que les Anglois Possèdent dans l'Amerique Septentrionale, et en Particulier de la Jamaique, .. - Châtelain ,1713-1719. Copper engraving Size: 41 x 52cm (16 x 20 inches)



Verso: Blank Condition: Hand coloured. From: Atlas Historique. Amsterdam, Châtelain, 1713-1719.

Archipelague du Mexique ou Sont les Isles de Cuba, Espagnole, Jamaique, etc., (131) 1688,

Coronelli, coloured, facsimile, 34 by 47 cm..

Record from catalogue of the British Library:

Full Record

1 1111 110001 11	
Format options:	Standard format Summary MARC tags
Record 1 out of 3	No Previous Record Next Record
System number	004955582
Cataloguing level	Minimal record



Title	Archipelague du Mexique où sont les isles de Cuba, Espagnole, Jamaique, etc. (Téâtre de la guerre en Amérique telle qu'elle est à présent possedée par les Espagnols, Anglois, François, et Hollandois, etc.) Par Pierre
	Mortier.
Publisher/year	Amsterdam, [1720]
Physical descr.	2 Sh.
Subject	WEST INDIES Maps and charts 1720.
Other editions	[Archipelague du Mexique où sont les isles de Cuba, Espagnole, Jamaique, etc. (Téâtre de la guerre en Amérique telle qu'elle est à présent possedée par les Espagnols, Anglois, François, et Hollandois, etc.) Par Pierre Mortier] Amsterdam, [1740?]
Related item	Other edition available: [Archipelague du Mexique où sont les isles de Cuba, Espagnole, Jamaique, etc. (Téâtre de la guerre en Amérique telle qu'elle est à présent possedée par les Espagnols, Anglois, François, et Hollandois, etc.) Par Pierre Mortier]
Holdings (All)	Details
0 ()	* 79455.(46.)
interps	

De Caribese Eyl unde Tuffehen St. Lucia on St. Christoffe, (132) 1720?, Van Keulen, coloured photograph of manuscript map, 30.5 by 50.5 cm.

Information from the Map Library of the University of Leiden:

3.171:7.450 De Caribese eijlande tusschen St. Luzia en St. Chrisoffel . – [ca. 1:500,000]. – W 063 deg. Tot Amsterdam: bij G. van Keulen aen de Nieuwen Brugh, [ca. 1720]: manuscript en kpergravure, gekleurd; 58.5 by 98.5 cm. – (Collectie van Keulen; [305] Zonder notitie "Origineele". – Schaalstok: 20 Duijtsche mijlen – Zuidwest boven. – Met kustprofiel. –



Met 3 bijkaarten 1: De West kust van het eijland Guardalupa int grrodt. 2: De Rondom baaij van St. Luzia int grood. 3: de eijlanden Sanctos into groodt. Oud signatuur: Port 286 N 69 003-10-008

West Indien, (133) 1720, Van Keulen, black and white. Two photographic prints on portions of the map: 23 by 26.5 cm., and 44 by 31 cm.

Information from the catalogue of the British Library:

System number	004955587
Cataloguing level	Minimal record
Title Pascaerte van	West-Indien.
Publisher/year	Amsterdam : J. van Keulen, [1720?]
Subject WEST	INDIES Maps and charts 1720.
Holdings (All)	Details
Shelfmark Maps '	* 79455.(18.)
Geographic class.	912.729 ddc



<u>Grand Theatre de la Guerre en Amerique</u>, (134a and 134b) 1730, Ottens, two sheets covering selected portions of the Caribbean islands (Porto Bello, Cartagena, Curacao, St. Augustine, Havana, Santo Domingo, Cuba, Bahamas, part of Florida), black and white, photocopies, each sheet c. 55 by 45 cm..

Information for each sheet from the catalogue of the British Library:



004826123 *System number Cataloguing level* Minimal record Title Grand Théâtre de la Guerre en Amerique, &c. (Nouvelle Carte de l'Isle de Curacao ... [Scale,] 3 lieues d'Allemagne[= 40 mm.].) Coloured. *Cartographic data* [Scale,] 3 lieues d'Allemagne[= 40 mm]. Publisher/vear [1730] *Physical descr.* 6 Sh. 560 x 445 mm. *Subject* CURACAO, West Indies (Island) -- 1730. [Grand Théâtre de la Guerre en Amerique, &c. (Nouvelle Carte de l'Isle Other editions de Curacao ... [Scale,] 3 lieues d'Allemagne[= 40 mm.].) Coloured] [1735] (Uk)MP17.0000037852.1 Related item Other edition available: [Grand Théâtre de la Guerre en Amerique, &c. (Nouvelle *Carte de l'Isle de Curacao ... [Scale,] 3 lieues d'Allemagne[= 40 mm.].) Coloured]* Details Holdings (All)

Shelfmark Maps 69815.(6.) Geographic class. 912.729 ddc

System number 004789430

Cataloguing level Minimal record

Title Grand Théâtre de la Guerre en Amerique ... [Scale,] lieues communes d'Allemagne ... 45[=100 mm.]. (Nova Isthmi Americani, etc., Nova Tabula exhibens Insulas Cubam et Hispaniolam, etc., Nouveau plan ... d'Acapulco, A Draught of St. Augustin, Plan de la baye de Carthagena, Nouvelle Carte de l'Isle de Curacao, La Havane, Plan ... de S. Domingue, Harbour of Porto Bello, Plan de la Vera Cruz.) Coloured.

Cartographic data [Scale,] lieues communes d'Allemagne ... 45[=100 mm].

Publisher/year Amsterdam : R. & I. Ottens, [1730]

Physical descr. 6 Sh. 560 x 445 mm.

Ownership Copy at Maps K.Top.123.18. Part of King George III's Topographical Collection. Donated to the nation by George IV.

Citation/references British Museum, Catalogue of Maps, Prints, Drawings, etc., forming the geographical and topographical collection attached to the Library of his late Majesty King George the third, etc., London, 1829.

Subject AMERICA. -- Military art and science - -- Maps and charts -- 1730.

Added name George III, King of Great Britain, 1738-1820, former owner.

George IV, King of Great Britain, 1762-1830, donor.

Other editions[Grand Théâtre de la Guerre en Amerique ... [Scale,] lieues communes
d'Allemagne ... 45[=100 mm.]. (Nova Isthmi Americani, etc., Nova Tabula exhibens Insulas
Cubam et Hispaniolam, etc., Nouveau plan ... d'Acapulco, A Draught of St. Augustin, Plan de la
baye de Carthagena, Nouvelle Carte de l'Isle de Curacao, La Havane, Plan ... de S. Domingue,
Harbour of Porto Bello, Plan de la Vera Cruz.) Coloured] [1735] (Uk)MP17.0000004818.1
Related item Other edition available: [Grand Théâtre de la Guerre en Amerique ... [Scale,]
lieues communes d'Allemagne ... 45[=100 mm.]. (Nova Isthmi Americani, etc., Nova Tabula
exhibens Insulas Cubam et Hispaniolam, etc., Nouveau plan ... d'Acapulco, A Draught of St.
Augustin, Plan de la baye de Carthagena
Holdings (All)

Holdings noteMap Collections Maps K.Top.123.18. [Another copy of sheets 5 and 6]ShelfmarkMaps 69815.(6.)ShelfmarkMaps K.Top.123.18.

Geographic class. 912.7 ddc

<u>A New Map of the English Empire in the Ocean of America</u>, (135) 1730 (?), Browne, black and white photocopy, 63 by 52 cm.

Information from the catalogue of the British Library:

System number004955590Cataloguing levelMinimal recordTitleA new Map of the English Empire in the Ocean of America,
or the West Indies (the Islands of Jamaica, Barbadoes, Bermudas,
Tobago, St. Christopher's, and Antigua).Publisher/yearLondon : Chr. Browne, [1730?]



Copy at Maps K.Top.123.16. Part of King George III's Topographical Collection. *Ownership* Donated to the nation by George IV. *Citation/references* British Museum, Catalogue of Maps, Prints, Drawings, etc., forming the geographical and topographical collection attached to the Library of his late Majesty King George the third, etc., London, 1829. WEST INDIES - -- Maps and charts -- 1730. Subject Added name George III, King of Great Britain, 1738-1820, former owner. George IV, King of Great Britain, 1762-1830, donor. Holdings (All) Details Shelfmark Maps K.Top.123.16. Geographic class. 912.729 ddc

Carte d'une Partie de L'Amerique pur la Navigation des Isles et du Golfe de Mexique, (136)

1740, Buache, black and white photocopy, 92 by 50 cm.

Information from the catalogue of the Philadelphia Print Shop, Ltd.:

Philippe Buache after Henry Popple. "Carte d'une Partie de l'Amerique pour la Navigation des Isles et du Golfe du Mexique avec l'interieur des Terres depuis la Bermude jusqu'a Cayenne." Paris: P. Buache, 1740. 19 1/4 x 36 5/8. Engraving. Very good condition. Lowery: 358.



A rare sea chart of the West Indies and surrounding lands by Philippe Buache. Though Buache had drawn a manuscript map of the Gulf region before Popple's map was published, he updated his rendering to take into account the improved information. Though the focus is on the navigational information, with soundings, shoals, currents, and so forth, Bucahe includes much information of the interior of South America, Central America, and what the southern part of present-day United States from Texas to Georgia. With its large size and typical French attention to detail, this is one of the best maps of the region from the first half of the eighteenth century.

Isles D'Amerique dites Caribes ou Cannibales et de Barlovento, (137) early 18th century, d'Abbeville, Paris, black and white photocopy, 26 by 34 cm..

Although this item does not appear in the on-line catalogue of the British Library, the item is contained in the King's Topographic Collection, Vol. CXXIII, no. 63.



Dominia Anglorum in Parecipuis Insulis Americae, (138) 1745, Nuremberg, black and white

photocopy, 61 by 51 cm..

Information from the catalogue of the British Library:

004955604 System number *Cataloguing level* Minimal record [Dominia Anglorum in praecipuis Insulis Americae, ut sunt Title Insulae S. Christophori, Antegoa, Jamaica, Barbados, nee non Insulae Bermudes, vel Sommers dictae, singulari Mappâ omnia exhibita et edita ab Homannianis Heredibus] [Another edition] Edition [Nuremberg], [1745?] *Publisher/vear* WEST INDIES - -- Maps and charts -- 1745. Subject Related item Dominia Anglorum in praecipuis Insulis Americae, ut sunt Insulae S. Christophori, Antegoa, Jamaica, Barbados, nee non Insulae Bermudes, vel Sommers dictae, singulari Mappâ omnia exhibita et edita ab Homannianis Heredibus (Uk)MP17.0000153450 Related item Other edition available: Dominia Anglorum in praecipuis Insulis Americae, ut sunt Insulae S. Christophori, Antegoa, Jamaica, Barbados, nee non Insulae Bermudes, vel Sommers dictae, singulari Mappâ omnia exhibita et edita ab Homannianis Heredibus. Holdings (All) Details Shelfmark Maps * 79457.(1.)

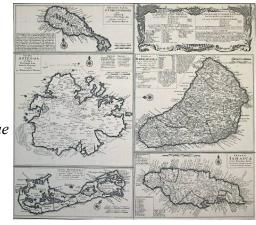
Geographic class. 912.729 ddc

Partie de la Mer du Nord, où trouvent Les Grandes et Petites Isles Antilles, et Les Isles

Lucayes, (139) 1750, Sr. Robert, black and white, photocopy, 60 by 48 cm.

Information from the catalogue of the British Library:

System number Cataloguing level Title Publisher/year	004955605 Minimal record Partie de la Mer du Nord, ou se trouvent les grandes et petites Isles Antilles, et les Isles Lucayes, par le Sr Robert. 1750.	
Citation/references	ritish Museum, Catalogue of Maps, Prints, Drawings, etc., forming the eographical and topographical collection attached to the Library of his	
Ownership	late Majesty King George the third, etc., London, 1829. Copy at Maps K.Top.123.11. Part of King George III's Topographical Collection. Donated to the nation by George IV.	
Subject	WEST INDIES Maps and charts 1750.	
Added name	George III, King of Great Britain, 1738-1820, former owner.	
	George IV, King of Great Britain, 1762-1830, donor.	
Holdings (All)	Details	
Shelfmark	Maps K.Top.123.11.	



A New and Correct Map of the Caribbee Islands from the latest Observations, (140) 1751,

Bontein, black and white London, 1751, 33 by 50 cm..

Information from the catalogue of the British Library.

System number004955607Cataloguing levelMinimal recordTitleA new and correct Map of the Caribbee Islands, by A. Bontein.Publisher/year1751.

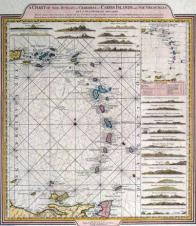


Copy at Maps K.Top.123.66.1. Part of King George III's Topographical *Ownership* Collection. Donated to the nation by George IV. British Museum, Catalogue of Maps, Prints, Drawings, etc., forming the *Citation/references* geographical and topographical collection attached to the Library of his late Majesty King George the third, etc., London, 1829. WEST INDIES - -- Maps and charts -- 1751. Subject Added name BONTEIN, Archibald. George III, King of Great Britain, 1738-1820, former owner. George IV, King of Great Britain, 1762-1830, donor. Holdings (All) Details Shelfmark Maps K.Top. 123.66.1. Geographic class. 912.729 ddc

<u>A Chart of the Antilles or Charibbee, or, Caribs islands with the Virgin Isles</u>, (141) 1784, Faden. Three copies: black and white photocopy (46 by 53 cm.); black and white photocopy (40 by 47 cm.); and coloured facsimile (47 by 60 cm.).

Information from the David Rumsey collection:

Author: Delarochette, L.; Faden, William Date: 1784 Short Title: Antilles, Charibbee Islands. Publisher: London: William Faden Type: Atlas Map; Chart Map Obj Height cm: 53 Obj Width cm: 46 Scale 1: 2,700,000



Note: "Engraved map. Full hand col. Relief shown pictorially. Inset map: Positions ascertained by courses and distances given; on a scale reduced the the third. Includes 23 coastal profiles. ""53"" on verso." Reference: LC Maps of North America, 1750-1789, 1977; Catalogue of maps of Hispanic America, v. 1, p. 278. World Area: West Indies Full Title: A chart of the Antilles, or Charibbee, or Caribs Islands, with the Virgin Isles, by L.S. de la Rochette, MDCCLXXXIV. London: published by Wm. Faden, Geographer to the King, Charing-Cross, March 1st, 1784. W. Palmer, sculp. List No: 2104.056 Page No: 53 Series No: 58 Publication Author: Faden, William *Pub Date: 1811* Pub Title: (General atlas. 1811) Pub Reference: Cf Phillips 6010, 6013, 6047. Pub Note: See note field above. Pub List No: 2104.000 Pub Type: World Atlas Pub Maps: 56 Pub Height cm: 60 Pub Width cm: 47 Image No: 2104056 Institution: Rumsey Collection Ownership Statement: Copyright 2005